Coalition of Attorneys Representing Municipalities And Citizens in New York State Wind and Solar Project Siting Proceedings

Sustainablerenewables@gmail.com

4939 Conlan Rd. Great Valley, New York 14741 716-790-6141

1676 Rogers Road Franklinville New York 14737 716-863-4000

September 13, 2023

Thank you for the opportunity to comment and for meeting with our group of upstate attorneys representing municipalities and community groups in the siting of renewables. The work we have collectively performed has largely been *pro bono* or at rates significantly below market for such work. Since we all have had extensive experience with the Alle-Catt Wind Energy Project (hereinafter "Alle-Catt") we have used that proceeding to provide examples for the topics we discussed with your group.¹

Introduction

Upstate, 91% of electricity is generated by clean energy, but only about 6% is generated by renewables (wind and solar). NYISO, *Power Trends 2023*, Figs. 19 and 20. The remainder of upstate's clean energy is hydro and nuclear power, which are reliable. Virtually none of this clean energy reaches downstate, where 94% of electricity is generated by fossil fuels. *Id.*, Fig. 20.

In 2022 in New York, 154 MW of solar generated 110 GWh of energy, and 2,051 MW of wind generated 4,825 GWh. Combined, this provided only 5.5% of New York's total electric generation. Since the CLCPA requires, among other things, that a minimum of 70% statewide electric generation be *produced* by renewable energy systems by 2030, the State has the Sisyphean task of increasing the generation rate for renewables in the next seven years more than twelvefold. It is not just or reasonably possible to attempt to achieve this goal. Near-certain failure to achieve that goal will deepen the public lack of trust in government planning.

Given the low carbon density of the upstate grid, there is little carbon that could be displaced by encouraging more large-scale renewables. This is reflected in wind curtailments, which doubled from 2021 to 2022.²

Once the 2030 deadline has come and gone, the 2040 goal of the CLCPA will remain: 100% zero-emission electricity by 2040, without regard to technology. Although it should be apparent today that the 2030 goal is not feasible, this will surely become apparent by 2040, increasing interest in the only available technology

¹ The underlying documents referenced can be found on the "Document Matter Master" (DMM) for that project. *See*

 $[\]frac{https://documents.dps.ny.gov/public/MatterManagement/CaseMaster.aspx?MatterCaseNo=17-F-0282.$

² NYISO, *Power Trends 2023*, Fig. 17, available at https://www.nyiso.com/power-trends.

that could achieve the 2040 goal, nuclear power. For that reason and in order to attempt to reasonably achieve the State's goals, nuclear must be the focus of our efforts, right now.

Onshore large-scale wind operates at 25% of its MW design capacity, solar operates at 14%. Nuclear operates at over 90%.

This year, the Province of Ontario, Canada canceled all wind contracts and committed to build six large nuclear power plants and plans to integrate small-scale modular nuclear reactors into its grid.³ Sweden has committed to expand nuclear power in order ensure grid reliability.⁴ California has halted its policy of decommissioning nuclear power plants.⁵ The environmental and social impacts of nuclear power are far less than renewables. The enormous environmental, monetary and social burdens of solar and wind explain the growing opposition to large-scale renewables and growing interest in generation of electricity from fission.

Transmission Constraints

Upstate New Yorkers also understand that no matter how many renewable resources are approved and sited here, the ability to move the energy produced by those upstate resources to where it is needed—downstate—is not possible. We cannot get there from here. Yet, the state siting agency continues to be enamored with the idea of approving and siting large scale renewables in upstate New York's virtually carbon free generating environment, without regard to the ability to actually transmit the energy to fossil fuel dependent downstate.

For instance, the Siting Board in the Alle-Catt case rejected the idea that the State should be able to transmit the power generated by renewables to where it is needed at the time the projects are approved and built. It stated: "We agree with CCC [Coalition of Concerned Citizens] and ACWE that the record establishes that there are transmission constraints between upstate and downstate. We also agree that these constraints will need to be resolved at some time in the future if the State is to receive the full benefits of renewable energy projects that are sited upstate. We do not agree with CCC that these constraints must be addressed before we approve any further upstate renewable energy projects. Requiring the resolution of future Statewide transmission issues before individual projects can be sited and approved would be putting the cart before the horse. . . . Pausing the siting process until future transmission issues are solved would only serve to unduly and unreasonably delay

³ Curtis Heinzl, "Canada Turns to Nuclear After 30-Year Pause to Meet Demand Surge", *Bloomberg Law* (July 31, 2023), available at https://news.bloomberglaw.com/environment-and-energy/canadaturns-to-nuclear-after-30-year-pause-to-meet-demand-surge.

⁴ Niklas Pollard and Anna Ringstrom, "Sweden makes regulatory push to allow new nuclear reactors", *Reuters* (January 11, 2023), available at https://www.reuters.com/world/europe/sweden-makes-regulatory-push-allow-new-nuclear-reactors-2023-01-11/.

⁵ Kavya Balaraman, "California planned to close down its last nuclear plant by 2025 and replace it with clean energy. What went wrong?", *Utility Dive* (Sept. 9, 2022), available at <https://www.utilitydive.com/news/california-planned-to-close-down-its-last-nuclear-plant-by-2025-what-went/631264/.

the achievement of the State's clean energy goals."6

The above statement was made in 2020 by the Siting Board in granting Alle-Catt's Certificate. In 2023, Alle-Catt asked for a 10-year extension on its Certificate until 2030, as a result of lack of capacity and transmission capability.

Such delays in the siting process, due wholly to the developer's inability to adequately develop its project, are typical of the siting process. Contrary to the narrative that opponents of siting bogged down the process (and should whose participation in the process therefore should be diminished), it is our experience that developers take several months to respond to reasonable criticisms of a draft application by *agency parties* to the proceeding. Under PSL Article 10, this typically required several rounds of revisions and review comments, adding one or more years to the pre-application phase.⁷ The pre-application phase has largely been eliminated under the Office of Renewable Energy Siting (ORES), but at the expense of responsible application development and public participation. This change, in turn, has elevated resistance to large-scale renewables in the rural areas where they must be sited.

Industrial Scale Solar and Wind Degrade Extensive Resources.

Rural landowners resist the landscape-destroying sprawl that comes with weather-dependent large-scale renewables because renewables require unprecedented amounts of land, provide few or no permanent jobs in the community, and have dramatic adverse impacts on the local environment. Wind farms pose significant risks to local public health because of industrial noise and shadow flicker, a strobing of sunlight cast miles away from wind turbines. Nuclear power is among the safest sources of energy and compared to renewables requires far less land. *See* Appendix A.

Disproportionate Land Use

Alle-Catt is the largest wind farm approved in New York. The project requires a 106 square-mile project area, defined as the five-mile impact zone around 33,000 acres of leased private property parcels. By contrast, the median land area required for the nation's existing nuclear power plants is 1.3 square miles per 1,000 MW of capacity.⁸

Lack of Good Paying Jobs

Wind and solar farms provide virtually no high-paying permanent jobs since operations requires few workers. All large-scale wind and solar projects in New

⁶ PSC Case 17-F-0282, *Application of Alle-Catt Wind Energy LLC*, Order Granting Certificate of Environmental Compatibility and Public Need, with Conditions (June 3, 2020), 83.

⁷ See 16 NYCRR § 1000.5 (providing for a scoping and stipulations process, meant to narrow the scope of issues that should require a hearing).

⁸ Nuclear Energy Institute, "Nuclear Needs Small Amounts of Land to Deliver Big Amounts of Electricity", https://www.nei.org/news/2022/nuclear-brings-more-electricity-with-less-land, or 200-400 ha (~500-1,000 acres). Vaclav Smil, *Power Density: A Key to Understanding Energy Sources and Uses* (2015), 154.

York receive final assistance from a local Industrial Development Authority (IDA), which is required to report the number of permanent jobs generated by each project. For a typical wind farm in Steuben County, Howard Wind LLC, the county IDA reports two "full time equivalent" jobs were created. Nuclear power provides 500-800 high-paying permanent jobs.

Disproportionate Environmental Impacts

Approval of the Alle-Catt wind project is based on the following facts found in the Recommended Decision of the hearing examiners and accepted by the Article 10 Siting Board (RD). Based on NYDEC estimates, "between 480 and 515 bird fatalities annually" would occur, (RD, 75), including "six State-listed birds", listed as threatened or endangered, (RD, 55-56, 84); at least 41 additional bald eagle fledglings (a seventh State-listed bird) will be killed by collision with moving wind turbine blades and nest failure over 30 years, attributed to just one active nest, and there are "six other active breeding nests in close proximity"; (RD, 72-73); between 26,000 and 39,500 bats will be killed by the project over 30 years, including two species listed as threatened or endangered, (RD, 58-59, 65); the project would remove 1,550 acres of interior forest, and would fragment about 5,900 acres of unbroken forest, (RD, 25-26, 29); and "the presence of wind turbines may: displace grasslands birds from otherwise suitable habitat; decrease nesting success; and change foraging behavior", including the threatened Upland Sandpiper. (RD, 86). The project site is located over an active earthquake fault system.

"[A] bull's eye of elevated seismic risk" occurs within the project area, according to testimony by intervenor's earthquake expert, and the Siting Board credited this information as the basis for additional preconstruction assessment.¹³

Wind Turbine Noise

Every major wind project to be addressed in the siting process in New York has in some manner addressed the health impacts of noise from wind technology. With regard to wind turbine noise, the PSL Article 10 Siting Board has recognized that "the science is evolving." Nevertheless, every wind farm project approved by the

⁹ Steuben County IDA, Public Authorities Reporting Information System (PARIS) Report on Howard Wind, 2016 calender year, on file with Mr. Abraham (obtained by FOIL request).

¹⁰ Cf. PSC Case 17-F-0282, Application of Alle-Catt Wind Energy LLC, Order Granting Certificate of Environmental Compatibility and Public Need, with Conditions (June 3, 2020), 4.

¹¹ Alle-Catt's Application, Exhibit 22 ("Terrestrial Ecology and Wetlands"), at 26, acknowledges that local bat populations will not survive the mortality rate caused by wind turbines.

¹² "Forest fragmentation occurs when large blocks of contiguous forest are divided or broken into smaller patches as a result of clearing or canopy removal. Fragmentation may affect the movement, breeding, roosting, or nesting behavior of birds and bats, and degrade overall habitat suitability." RD, 25.

¹³ Order Granting Certificate of Environmental Compatibility and Public Need, with Conditions, 70-73. Cf. Direct Testimony of Dr. Robert Jacobi (October 4, 2019).

¹⁴ PSC Case 16-F-0328, Application of Number Three Wind LLC for a Certificate of Environmental Compatibility and Public Need Pursuant to Article 10 for Construction of a Wind Project Located in Lewis County, Order Granting Certificate of Environmental Compatibility and Public Need, with Conditions (November 12, 2019), 69-70; PSC Case 14-F-0490, Application of Cassadaga Wind LLC

Siting Board or ORES has adopted the industry-recommended average long-term sound level limit of 45 dBA.

In the Alle-Catt case, intervenor's acoustic experts submitted sound studies conducted in five area communities showing that pre-existing sound levels are below 30 dBA during the day, and below 25 dBA at night when wind turbines operate most frequently. NYSDEC noise policy states that a change in the acoustic environment of 20 dBA or more is "very noticeable to intolerable"; impacts greater than 5 dBA are "intrusive". Based on extensive survey research reviewed by the Acoustic Society of America and incorporated into acoustic standards issued by the American Nation Standards Institute, to avoid public health risks due to elevated (generally pulsating) noise including the adverse health effects that ensue from chronic sleeplessness, the percentage of residents who are predicted to become "highly annoyed" by a new noise source should be less than 10%. 16

Based on these considerations, and current research including on a recent report by the World Health Organization, the New York State Department of Health testified in the Alle-Catt case that wind turbine noise greater than the equivalent of 38-39 dBA would fail to achieve "the protection of public health in New York State". ¹⁷ Intervenors offered the testimony of the chair of Standards Committee at the American Acoustic Society who supported the recommendation. ¹⁸ The recommendation was rejected by the Siting Board, which adopted the wind industry standard.

Shadow Flicker

In the Alle-Catt case, the state Department of Health also testified that:

Wind facilities also have the potential to annoy community members through, not only noise, but visual impacts, including shadow flicker

for a Certificate of Environmental Compatibility and Public Need Pursuant to Article 10 to Construct a Wind Energy Project, Order Granting Certificate of Environmental Compatibility and Public Need, with Conditions (January 17, 2018), 75.

¹⁵ NYSDEC, Program Policy DEP-00-1, Assessing and Mitigating Noise Impacts (rev. February 2, 2001), 15, Table B, available at

https://www.dec.ny.gov/docs/permits ej operations pdf/noise2000.pdf>.

¹⁶ For example, a 2016 Health Canada study found that, "on average, about 13% percent of those exposed to noise levels of 45 Ldn would be highly annoyed". Note that "Ldn" and "Lden" penalize 24-hour noise sources by adding decibels for evening and nighttime operations. As a result, 45 dBA Lden or 45 dBA Ldn is the equivalent of 38-39 dBA Leq (average).

¹⁷ PSC Case 17-F-0282, *Application of Alle-Catt Wind Energy LLC*, Testimony of Henry M. Spliethoff, M.S. Research Scientist, NYSDOH (November 27, 2019), 13:6-7. *See also id.*, 6:5-6 ("It is important for public health that noise impacts be kept below levels understood to be harmful to health."). A comprehensive study found that "[h]igh annoyance at 45 dBA Lden was about 24%" for wind turbine noise. *Id.*, 14 (citing Hongisto, V., Oliva, D., and Keränen, J., "Indoor noise annoyance due to 3–5 megawatt wind turbines: An exposure-response relationship," 142 J. ACOUST. SOC. AM. 2185 (2017), available at https://pubs.aip.org/asa/jasa/article/142/4/2185/853392/Indoor-noise-annoyance-due-to-3-5-megawatt-wind).

¹⁸ See PSC Case 17-F-0282, Application of Alle-Catt Wind Energy LLC, Direct Testimony of Paul D. Schomer, Ph.D., P.E. (October 7, 2019); Exhibit Schomer-1 to same (resume); Surrebuttal Testimony of Paul D. Schomer (December 2, 2019).

from rotating turbine blades. The Health Canada study reported a clear and statistically significant association between minutes per day of flicker exposure and annoyance with flicker. As maximum minutes per day of shadow flicker exposure increased, the percentage of those who reported being highly annoyed by shadow flicker increased from 3.8% at 0-10 minutes/day, to 5.2% at 10-20 minutes/day, to 13.5% at 20-30 minutes/day, to 21.1% at more than 30 minutes per day. This suggests that even exposures as low as 20 minutes per day could result in high annoyance levels at more than 10%. . . . the applicant is not burdened by the requirement of meeting the 30 minutes per day limit at all nonparticipating receptors. ¹⁹

Accordingly, the Department of Health recommended limits on exposure to shadow flicker of 30 minutes per day, and 30 hours per year. The recommendation was rejected by the Siting Board, which adopted the wind industry standard, 30 hours per year, with no limit on per-day exposure.²⁰

Property Value Decline

Three of the Towns in the Alle-Catt proceeding appeared as an intervenor and presented testimony by Ms. Amy Benjamin, a Real Estate Agent and Mr. Robert Strell, a certified property appraiser, that property values would be negatively impacted by the Alle-Catt project. Ms. Benjamin provided reference to a number of studies that confirm residential property value decline associated with proximity to utility scale wind farms. Further, Mr. Strell was retained to perform a pre-project, post-project property valuation of a Rushford property owned by a Mr. Dennis Galuzzo. Strell provides a credible analysis of loss for Mr. Galuzzo's property in the event of a siting of one or more industrial wind turbines in proximity to his Rushford home.²¹

The Three Towns also presented several studies through Amy Benjamin and adopted by Robert Strell which rebut Alle-Catt's claim that there will be no impact on property values, as follows:

• "Gone with the Wind: Valuing the Visual Impacts of Wind turbines through House Prices" by Stephen Gibbons published by the UK Spatial Economics Research Centre in April 2014, finding that "operational wind farm developments reduce prices in locations where the turbines are visible, relative to where they are not visible, and that the effects are causal. This price reduction is around 5-6% on average for housing with a visible wind farm within 2km, falling to under 2% between 2-4km, and to near zero between 8-14km, which is at the limit of likely visibility. Evidence from comparisons with places close to wind farms, but where wind farms

¹⁹ PSC Case 17-F-0282, *Application of Alle-Catt Wind Energy LLC*, Testimony of Henry M. Spliethoff, 18.

²⁰ Note that New Hampshire limits the number of hours per year a residence may be exposed to shadow flicker to eight hours per year. New Hampshire, RSA 162-H:10-a (Wind Energy Systems) (2014).

²¹ Exhibit 465.

are less visible suggests that the price reductions are directly attributable to turbine visibility. As might be expected, large visible wind farms have much bigger impacts that extend over a wider area."²²

- "Exploring the impact of the proposed Galloo Island energy project" by Martin Heintzman, et al, conducted for the Town of Henderson, New York, submitted by the Nanos Clarkson University Research Collaboration dated January 2016, finding that the proposed Galloo Island wind project is likely to have a negative impact on land valuations in the Town of Henderson.²³
- "Values in the Wind: A Hedonic Analysis of Wind Power Facilities" by Martin Heintzman, et al published in volume 88, issue 3 of Land Economics at pages 571-588 on August 1, 2012, an abstract of which was submitted, finding that "From a policy perspective, these results suggest that existing compensation schemes may not be fully compensating those landowners near wind developments, in some areas, for the externality costs that are being imposed. Existing PILOT programs and compensation to individual landowners are implicitly accounted for in this analysis, since we would expect these payments to be capitalized into sales prices, and still we find largely negative impacts in two of our three 2 counties. This suggests that landowners, particularly those who do not have turbines on their properties and are thus not receiving direct payments from wind developers, are being harmed and have an economic case to make for more compensation. That is, while the markets for easements and PI-LOT programs may be properly accounting for harm to those who allow turbines on their property, they appear not to be accounting for harm to others nearby. This is a clear case of an uncorrected externality. If, in the future, developers are forced to account for this externality through increased payments, this would obviously increase the cost to developers and make it that much more difficult to economically justify wind projects;" and that "in comparing those environmental benefits [of wind 17 farms], we must include not only costs to developers (which include easement payments and PILOT programs), but also these external costs to property owners local to new wind facilities. Property values are an important component of any cost-benefit analysis and should be accounted for as new projects are proposed and go through the approval process."²⁴
- "The Impact of Wind Farms on Property Values: A Geographically Weighted Hedonic Pricing Model" by Yasin Sunak, et al, published as FCN Working Paper No. 3/2012 (revised March 6 2013), an abstract of which was submitted, finding that "proximity, measured by the inverse distance to the nearest wind turbine, indeed causes significant negative impacts on the surrounding property values."²⁵

²² Exhibit 466.

²³ Exhibit 467.

²⁴ Exhibit 468.

²⁵ Exhibit 469.

- "The Vindication of Don Quijote: The impact of noise and visual pollution from wind turbines on local residents in Denmark" by Cathrine Ulla Jensen, et al, published as an IFRO Working Paper by the University of Copenhagen Department of Food and Resource Economics in 2013, finding that "wind turbines have a significant negative impact on the price schedule of neighboring residential properties. The visual pollution accounts for 3.15% of the residential sales price. The price premium declines with distance by about 0.242% of the sales price for every 100 meters. The effect of noise depends on the noise level emitted and ranges from 3% to 7% of the sale price for residential properties."²⁶
- Letter from Michael S. McCann, CRA of McCann Appraisal, LLC to Mike McLaughlin, Chairman of the Adams County Board regarding wind turbine setbacks dated June 8, 2010, stating that "[r]esidential property values are adversely and measurably impacted by close proximity of industrial-scale wind energy turbine projects to the residential properties, with value losses measured up to 2-11 miles from the nearest turbine(s), in some instances. [] Impacts are most pronounced within "footprint" of such projects, and many ground-zero homes have been completely unmarketable, thus depriving many homeowners of reasonable market-based liquidity or pre- existing home equity. []Real estate sale data typically reveals a range of 25% to approximately 40% of value loss, with some instances of total loss as measured by abandonment and demolition of homes, some bought out by wind energy developers and others exhibiting nearly complete loss of marketability."²⁷
- "Local Cost for Global Benefit: The Case of Wind Turbines" by Manuel Frondel, et al, published as RUHR Economic Papers number 791 in January 2019, estimating that "an average treatment effect (ATE) of up to 7.1% for houses within a one-kilometer radius of a wind turbine, an effect that fades to zero at a distance of 8 to 9 km. Old houses and those in rural areas are affected the most, while home prices in urban areas are hardly affected. These results highlight that substantial local externalities are associated with wind power plants." 28
- "Renewable Energy and Negative Externalities: The Effect of Wind Turbines on House Prices" by Martijn I. Dröes, et al, published by the Tinbergen Institute at TI 2014-124/VIII on 16 September 2014, finding that "house prices within a two kilometer radius of a turbine, after it has been constructed, decrease by about 1.4 to 2.3 percent on average. We find anticipation effects up to three years in advance of the construction of a wind turbine. We provide further evidence that the external costs of a wind turbine are at least 10 percent of its construction cost." ²⁹

²⁶ Exhibit 470.

²⁷ Exhibit 471.

²⁸ Exhibit 472.

²⁹ Exhibit 473.

Property value decline will also occur with the siting of a nuclear power facility, but it will impact a far smaller area than a wind farm covering over 30,000 acres. All of the other negative detriments of a large-scale renewable wind or solar industrial facility as noted above will be significantly mitigated with a nuclear facility.

Impacts on Community Character

The dramatic alteration of the character of the community was given short shrift by the applicant in the Alle-Catt and by the Siting Board, which relied on the applicant's account of impacts to community character and failed to acknowledge copious public comments on this subject. Indeed, as shown below, the local county government and the public became quite aware of the impacts of the project.

Additionally, the State Historic Preservation Office (SHPO) commented on Alle-Catt, finding that "the undertaking will have an Adverse Effect on cultural resources. The introduction of the sleek, ultramodern, approximately 590-foot tall kinetic wind turbines (up to 124 proposed) throughout this scenic landscape forever alters and changes the rural setting, which itself is a significant element in much of the survey area and serves as the backdrop for the architectural, cultural and scenic tourism heritage of these communities." The SHPO comment letter is provided here as Appendix B.

Article 10 requires that a Certificate applicant analyze community character and delineate in the application the project's adverse impacts on the same and identify avoidance or mitigation measures:

A description of community character in the area of the proposed facility, an analysis of impacts of facility construction and operation on community character, and identification of avoidance or mitigation measures that will minimize adverse impacts on community character. For the purposes of this paragraph, community character includes defining features and interactions of the natural, built and social environment, and how those features are used and appreciated in the community.³⁰

In the Alle-Catt matter, the applicant devoted a scant three paragraphs to discussion of the topic of community character in the initial application,³¹ none of which was meaningful, and ultimately concluded with a blanket statement that "[t]he addition of the Facility will not alter the community character." This description remained unchanged in the final application revision:

Development of the Facility Site is proposed for a rural portion of New York State that primarily is characterized by agricultural, residential, and forest land (See Figure 4-1). Each of the three host Counties (Allegany,

-

³⁰ 16 NYCRR § 1001.4(p)

³¹ PSC Case 17-F-0282, *Application of Alle-Catt Wind Energy LLC*, Application Exhibit 4: Land Use (December 18, 2019), 4-10).

Cattaraugus, and Wyoming) have identified the agriculture industry as critical to local economies within their respective comprehensive plans, described in Exhibit 4(e).

The Facility Site will introduce new visible elements (i.e., wind turbines) into the existing landscape of the primarily rural residential areas that surround the Facility Site. However, the visibility and visual impact of the wind turbines will be highly variable based on distance, number of turbines in the view, weather conditions, sun angle, extent of visual screening from topography and vegetation, scenic quality, viewer sensitivity and/or existing land uses. *The addition of the Facility will not alter the community character*.³²

Cattaraugus County is home to three out of six of the Proposed Host Towns in the Alle-Catt project and about half of the project's wind turbines. Alle-Catt's application, its update and revision all failed to include an appropriate analysis of the components, recommendations and objectives of the Cattaraugus County Comprehensive Plan Vision 2025³³ which contains robust resources regarding community character, and which significantly describes and evaluates community character. Quite simply, no better document than Vision 2025 exists to assist in an understanding of the importance of scenic beauty and preservation of rural amenities for the residents of Cattaraugus County.

Cattaraugus County is a very scenic area. It is characterized by wooded hillsides that form the foothills of the Appalachian Mountains, interspersed with farm fields and attractive settlements. Cattaraugus Creek runs through the picturesque Zoar Valley, a protected conservation area that is home to old growth forest and unique ecological features.³⁴

While agriculture, mining and forestry contribute to the local economy; the County's landscape contributes to the visual and cultural character of the County, and to the lifestyles and enjoyment of the residents. It is important to balance these differing roles in a sustainable manner. The County plays an important role in maintaining an appropriate balance and has the stature to promote 'best practices' in these fields.³⁵

Cattaraugus County's many natural resources have high quality and ecological integrity. These resources are important assets. Streams, groundwater and aquifers are important water sources that should be protected. The important functional role of wetlands in the ecological systems should be recognized. The scenic beauty of Cattaraugus County's natural features—streams, hillsides, and valleys—is valued by residents for their important contribution to the local quality of life. This intangible

_

³² *Id.*, Application Exhibit 4: Land Use (rev. 2) (July 31, 2019), 4-10 to 4-11) (emphasis added).

³³ Id., Ex. 491, parts 1, 2, 3 (Cattaraugus County Comprehensive Plan Vision 2025).

³⁴ *Id.*, Exhibit 491, part 1, 32.

³⁵ *Id.*, 10.

resource is also economically valuable because of its importance to the tourism component of the County's economy.³⁶

While wind energy is provided for and discussed in Vision 2025,³⁷ such industry and development is reserved for the industrialized areas of Cattaraugus County, and not for the rural residential regions of the County.³⁸ The Comprehensive Plan denotes that wind and other renewables needs to be comprehensively approached.³⁹ A wind project of this magnitude and containing such significant number of massive structures is not in keeping with Vision 2025.

In February of 2019, the Cattaraugus County Planning Board stated that the 600-foot-tall wind turbines being considered for the project are wholly inconsistent with the goals and objectives in Vision 2025, specifically Goal #1 *Cattaraugus County Will Retain Its Vital, Rural Character*:⁴⁰ Goal #1 provides:

Supports protecting the natural beauty, farmland, forests, and strong communities that makes up the County. This goal recognizes that this character contributes to the local economy and quality of life. Encouraging growth in areas with development will keep those areas strong while preserving rural character and protecting environmentally sensitive areas.⁴¹

Vision 2025 contains other important statements regarding community character as reflected in another goal of Vision 2025.

GOAL #5: Cattaraugus County Will Protect Its Important Environmental Assets – For Both Their Ecological and Their Economic Value. Supports stewardship of the County's wetlands, forests, mineral resources, rivers and other environmental assets. This goal supports public education about how these features contribute to the health of the environment, the economy, rural character and quality of life. It encourages better coordination among municipalities for protecting assets, such as streams, that cross municipal boundaries. It also supports the policies outlined in the Cattaraugus County Multi-Jurisdictional Hazard Mitigation Plan. 42

³⁶ *Id.*, 110.

³⁷ *Id.*, Ex. 491, part 1, 27.

³⁸ Id., 130. *See also id.*, Chapter X, "The Vision for the Future", at 12, which discusses growth areas and conservation areas, and outlines the goals, objectives and strategies for the future vision of the County: "The County's cities and major villages (including larger hamlets) are identified as growth areas. These locations benefit from prior investment in infrastructure and have traditionally served as the County's population centers. It makes sense to promote reinvestment in these areas. Conservation areas include ecologically sensitive lands, as well as land within the County's Agricultural Districts. Growth should be limited in these areas."

³⁹ *Id.*, part 2, 21.

⁴⁰ *Id.*, part 2, 130.

⁴¹ *Id*.

⁴² *Id*.

The County has many natural features of high quality and ecological integrity. As a complement to Placemaking, protecting these natural features contributes to quality of life. The County can take a leadership role in the stewardship of its natural environment.⁴³

Also, the Cattaraugus County Planning Board stated that the proposed height of the Alle-Catt turbines conflicts with the following county plan objectives –"protect the natural beauty that makes Cattaraugus County the 'Land of the Enchanted Mountains' and recognize the importance of communities, farmland, forested land, scenic vistas and other elements of 'Country Life' that contribute to the County's rural character."

The County Planning Board, at its January 31st meeting, motioned "Disapproval" of the Town of Farmersville Wind Energy Facility Local Law. The basis for our motion of disapproval was that the 33% increase in the allowed height of the turbines (from 450 feet to 600 feet) would have a significant intercommunity impact on neighboring municipalities.

This increase in height is inconsistent with the goals and objectives in the County's 2016 Comprehensive Plan, specifically Goal #1 "Cattaraugus County Will Retain Its Vital, Rural Character". Also, the proposed height of these turbines conflicts with the following two Objectives under Goal #1 Protect the natural beauty that makes Cattaraugus County the "Land of the Enchanted Mountains." Recognize the importance of communities, farmland, forested land, scenic vistas and other elements of "Country Life" that contribute to the County's rural character.⁴⁵

These goals were taken directly from Vision 2025's Goals and Vision for Cattaraugus County, including goals to "maintain our rural atmosphere in support of economic development purposes, particularly for tourism-related business" and "encourage new growth in appropriate locations, where there is already development and infrastructure to support it, and promote sustainable development within those communities." ⁴⁶

In assessing community character, it is equally important to take the temperature of local citizens as to their feelings on the subject and what they value about "defining features and interactions of the natural, built and social environment, and how those features are used and appreciated in the community." These observations were communicated in the course of the Alle-Catt proceeding in many ways—through postings to the DPS electronic docket system, testimony provided at the June 11, 2019 public hearings, communications from incoming Town Boards whose majorities had flipped in the 2019 November General Elections in opposition to the project, resolutions of the Cattaraugus County Legislature, the Letter from the

⁴³ *Id.*, 130.

⁴⁴ *Id.*, Ex. 484, Letter of Cattaraugus County Planning Board to the Town of Farmersville regarding Wind Law.

⁴⁵ *Id*.

⁴⁶ *Id.*, Ex. 491, part 2, 9.

Cattaraugus County Planning Board and the resolutions, and testimony provided by the three towns adjoining the project facility and direct testimony of a number of lay person residents.

Similarly, the comments from the public hearing held in Alle-Catt on June 11, 2019, provide excellent reference for the sentiment of the community as to Alle-Catt and who provided relevant commentary on community character.⁴⁷ There were sixtyeight (68) total speakers from the afternoon and evening sessions who provided sixty-nine (69) unique comments. Forty-eight (48) total speakers at the June public hearing resided in Proposed Host Towns⁴⁸ and of those, forty-four (44) were against the project and four (4) were in favor of the project. Twenty (20) total out of area speakers spoke with eight (8) for the project (primarily Union workers and business agents and an Invenergy leaseholder from another project), eleven (11) against the project (Gary Abraham who spoke against the project at both the morning and the evening session representing four community-based environmental groups and the Amish of Farmersville, and a number of speakers came from areas with existing wind projects or where Invenergy is proposing a project (Arkwright, Steuben County, Chautauqua County towns). One of the 20 out of area speakers took no position on the project (Karen Ash of the Concerned Citizens of Allegany County) but she voiced concerns about the health, welfare and safety of the county including electromagnetic fields, stray voltage, wildlife and property value decrease.

Various June 11, 2019 public hearing speakers provided valuable information on the rural amenities of the area and their meaning to them. One speaker testified:

Main concerns that we have are the government officials who are due to profit from this project either directly or by family members. We never got a survey asking our input on what the bordering leased land would do to our property. We feel our quiet enjoyment of our land, both visually and sound wise will be permanently taken away. The enormous height of the proposed windmills making the impact even more devastating than what you see on your trip from Arcade to Alden. A 102 years of a family farm we're doing everything we can to keep it, except sign a windmill lease. Our 267 acres will be ruined forever in our mind, we will never sign a windmill lease.

⁴⁷ Attendance at the hearings were likely underrepresented in terms of opposition to the project.

⁴⁹ June 11, 2019 Public Hearing Transcript, p 5-6. DMM 163.

While leaseholders as well as construction unions were telephoned by ACWE and asked to speak at the hearing, non-participating residents were sent mailers that only landed in their mailboxes on June 10, 2019, the evening prior to the day of the hearing. A good number of speakers noted this fact. *See* for example, *id.*, Public Hearing Transcript, June 11, 2019, pp 27, 32, 46, 67, 92, 103. One speaker testified "My wife and I invested hundreds of thousands of dollars into our farm. [Alle-Catt]'s public outreach on this project is severely lacking. Just last night I received notification of this hearing in my mailbox which they state was issued May 20th. Apparently, it takes three weeks to send a letter. I'm sure there is lots of residents still haven't received this notification. Something as important as

this the opportunity to talk to you judges the -- the only opportunity to actually talk in front of you, that's very important. I've spent hundreds of hours reviewing this application." *Id.*, Public Hearing Transcript (June 11, 2019), 27.

48 Forty-eight (48) speakers were from the Proposed Host Towns of Freedom, Farmersville, Centerville and Rushford and three (3) speakers were from the Proposed Host Town of Machias.

Another resident testified:

The 600 foot turbines again is so much out of character with the rural lands of Cattaraugus and Allegany and Wyoming County. Cattaraugus County in their land-use plan, it talks about preserving our natural heritage and natural viewpoints. I believe 600 foot turbines are in violation of that. And the company and the State should respect local land-use planning.⁵⁰

A Farmersville resident commented:

Cattaraugus County is already green. People come to this county to escape the city and industrial development. They come here because of the hills, the forest, the water, the trout fishing, the deer, the bear and the turkey et cetera. Power projects make sense in certain places of the state, but when you come to what's called the enchanted mountains, a power project does not makes sense. What are we going to start calling it? The power project mountains instead of the green enchanted mountains. It's time we said no to this project. Thank you.⁵¹

A number of residents in the Farmersville area provided testimony on how the Farmersville Swartzentruber Amish add to the character of the community. Barry Yavener testified as to the Swartzentruber Amish as a valuable cultural resource and addition to community character and the project's adverse impacts:

My main concerns were driven by the project's threat to quality of life and community character. I purchased my property in Farmersville with a view towards building my dream retirement home there and a large wood workshop. It was my hope and plan to work side by side with the Amish community to teach them fine furniture wood working skills and in turn learn advanced carpentry from them. I know a couple of the Amish families would like to open wood working shops and develop an industry in Farmersville and I wanted to be a part of that and help make Farmersville a wood working destination. . . .

I purchased the property in Farmersville and developed it as a retreat from city life and the frenetic pace of the city and the suburbs. Having industrial wind turbines intrude upon that quiet retreat is not what I want, and it is the opposite of why people buy land and settle in Farmersville. I looked around very hard before investing in Farmersville. I love Farmersville and its beautiful unobstructed vistas. My place sits almost 2000 feet above sea level and I can see far distances from my land. I love Rogers Road and my neighbors, all of whom had similar plans for retirement in Farmersville as I did, Dan Mack and his wife, Kevin Clapsadle and his wife and his extended

⁵¹ June 11, 2019 Public Hearing Transcript, p 40. DMM 163.

⁵⁰ June 11, 2019 Public Hearing Transcript, p 13. DMM 163.

family and Dot Lockridge and her family, etc. I am sick to my stomach over what this project will do to our beautiful community and I am very worried about what it will do to the Swartzentruber Amish who I view as an important part of our community and a distinct community, as to which I believe we have a critical stewardship. . . .

It is wonderful to be able to appreciate and see the Amish living a lifestyle that our forefathers did. It is enriching to me to have discourse with them and to be able to be a part of their community. I have a deep appreciation for their simple life, and I had hoped to forge a business relationship with them for their betterment and that of the community......This project will destroy our landscape and peaceful lifestyle. It will destroy my enjoyment of my property and the Amish community's way of life and ruin the landscape of Farmersville forever. ⁵²

Also, then incoming Farmersville Town Councilman Mark Heberling testified in response to the question as to whether Farmersville provided the rural amenities:

Yes, more than we anticipated [when we moved here]. We became close to the Amish community—probably as close as non-Amish people can be to Amish, who practice separation from the developed world as a general rule...We have the unique privilege of residing in what I call a "living museum." Driving down the road every day we can see the way things used to be for hundreds of years and enjoy a snapshot of history. I have always had a fascination with history, and owned and operated an antiques business specializing in primitives for many years. I cannot even describe how important it is to be able to appreciate and see the Amish go about their daily lives employing traditional methods of farming and living. It adds to the diversity of Farmersville to have the Amish decide to put down roots here and expand their community. The Amish have a special place in our lives, and we have become greatly enriched by our interactions with them. Many people from the City of Buffalo and surrounding suburban areas make special visits to our farm to observe the Amish farming lifestyle, have interaction with this community, grow an appreciation for their simple life, do trade with them and to enjoy the quiet, peaceful and beautiful area that we live in.⁵³

Mr. Heberling then testified that the project will industrialize what is rural,⁵⁴ threaten his way and the Swartzentruber Amish community's way of life and ruin the pristine landscape of Farmersville for decades—certainly for his lifetime. He concluded "It is incredibly ironic. The Amish community is most affected by this project, and they

⁵³ Heberling Direct Testimony TR 145-146 (uncorrected).

⁵² Direct Testimony of Barry Yavener Tr. 246-247.

⁵⁴ He testified that he will be able to view between 70 to 92 almost 600 foot tall industrial wind turbines from the Alle-Catt project from his property. Heberling Direct Testimony TR 142 (uncorrected).

have no need of electric power whatsoever."⁵⁵ The Swartzentruber Amish are an environmental Justice community in every sense of the term, yet they did not qualify under New York State's "definition" because they developed their Amish settlement in Farmersville and the surrounding community in 2011, after the 2010 Census, which is *still* being used by New York State as the marker for delimiting environmental justice communities.

A summary of public comments submitted in the Alle-Catt proceeding was filed by the president of one of the intervenor groups, who is an anthropologist. A portion of his analysis is shared here. It is notable that since his review another 448 comments have been posted on the DMM, the overwhelming majority of which were in opposition to the Alle-Catt project. No other project has garnered this much documented public outcry.

Of the four hundred and twenty-six (426) comments posted on the Department of Public Service 17-F-0282 Matter Master from 6/22/2017 to 1/8/2020, Fifty-Nine (59) comments were positive comments in favor of either Alle-Catt specifically or of wind energy in general. However, only ten (10) of the commenters self-identified as residents with local addresses in the project area. Four (4) identified themselves as outsiders to the five towns. Thus only (thirteen) 13 pro-Alle-Catt comments made specific references to details of the project and/or communities involved. The remaining forty-five (45) comments were "boiler plate" comments that only made reference to renewable or wind energy in general, or were simple statements such as "I support Alle-Catt Wind Farm." Further, many of the pro Alle-Catt commenters were not residents of the five towns - one resident noted that he had looked up some of the commenters and that at least ten (10) of the pro Alle-Catt commenters were not local residents and lived in other counties, some as far away as New York City:

Okay, I have read through many of these comments and I am simply amazed. Who are the majority of these people making simple minded statements such as "I support clean energy" etc. They do not live here! They do not live in the project area at all and they will not be impacted! Is this the best Invenergy can dig up? Candyse K Clarke for instance lives in Steuben County! Jason Douglas Saville lives in Warren County! Lorelei McBroom lives in NYC! Then some guy named Henry Hodges writes "It is high time NYC joins progress." What?

⁵⁵ Heberling Direct Testimony TR 146 (uncorrected).

⁵⁶ While Dr. Gaffin does not provide citations to comment numbers throughout his review (this exercise was not initially prepared for use in the post hearing initial brief, but rather for a sense of the community's sentiment towards the Alle-Catt project overall and the project's impact on community character generally) his analysis is helpful and thus it is shared here to assist the hearing examiners in their review. The examiners can certainly view this evidence for themselves at the source to determine the trustworthiness of this summary analysis. Frankly, even a short review of the DMM public comments will be striking in its fairly unified theme to anyone. The significant majority of commenters (even discounting duplicates, individuals with multiple entries and form letters from both sides) are opposed to this project and provide profound commentary on the project's impact on community character.

Come on, that is simply non-sensical. The list goes on and ON (Carol R. Fox, Jackie Cornwall, Barbara Griffin, Sarah Champion, Linda Carpenter, Philip Bechtel) Who are these people? These non stakeholders should have ZERO say in the fact that my neighbor is looking to place a 600 foot turbine dangerously near my property and that I will get shadow flicker. These non-impacted commenters are not going to get infrasound or shadow flicker. Why should I have to endure ANY SHADOW FLICKER? Why is 30 hours acceptable? Do the DPS people who are making these decisions FOR US have any shadow flicker or infrasound or visual viewshed impairment or property value decline? I DOUBT IT!⁵⁷

These non-local, non-specific comments, both in content, and by the very fact that they were not posted by residents of the project area, indicate the lack of familiarity with or understanding of the local community. The vast majority of the Three Hundred Sixty Seven (367) comments of Alle-Catt opponents state their addresses or living locations and other identifying local features and often stated their length of years living in one of the five towns, particularly Centerville, Freedom, Farmersville, and Rushford. Almost every opponent indicated that they were local residents, landowners, visitors to residents, tourists, and/or seasonal residents who come to the area for recreation. In virtually every case specific reference is made to specific characteristics of the community that would be destroyed or adversely affected. Thus, the public comments posted on the DMM are good data sources for local persons speaking about community character.

One commenter stated: "The point of the Article 10 process is to weigh the compatibility of a project with the character of the community." Under Article 10, "... community character includes defining features and interactions of the natural, built and social environment, and how those features are used and appreciated in the community." An Article 10 application must provide "an analysis of impacts of facility construction and operation on community character, and identification of avoidance or mitigation measures that will minimize adverse impacts on community character."

The definition recognizes that the sociocultural features of a specific geographic area interact with natural and built environment determine how that environment is "used and appreciated in the community." Id. The regulation requires "an analysis" of that use and appreciation.

Fifty Four (54) separate, individual comments (some signed by multiple people) made specific mention of the "enormous height" "monstrous", "invasive", "outrageous", "large-scale industrial" size of the proposed "metal monsters" which would "drastically" alter the physical landscape of the rural, forested, and agricultural area with "no tall structures", which

17

-

⁵⁷ PSC Case 17-F-0282, *Application of Alle-Catt Wind Energy LLC*, Public Comments, Comment 407 (September 12, 2019).

would "turn the town into a power plant", with the "busyness of a city" and act as "slaughtering machines for birds" at heights "not meant to be erected here in the country." Such structures loom over neighbors' and neighborhood visual and physical space, and are visible from miles around, and because of short setbacks would prohibit "participants" neighbors from building on their own property and abrogate seasonal residents' even minimal property protections.

Turbines of this number, size, and density with "structures (significantly) taller than the predominant vegetation" drastically alter the natural landscape and local land use patterns. According to DEC guidelines, such structures would clearly entail "large" (huge) adverse impacts to "an area that is currently rural and undeveloped." According to professional rural land use planners and according to the DEC the industrial scale turbines and their large-scale industrial construction clearly would produce a large [adverse] impact on the physical features, natural and man-made, of the communities as well as "severely alter" rural community character.

Eighty-one (81) individuals' comments refer to the industrial-scale, "city-like", unacceptable potential noise and shadow flicker which violate community character notions of quiet and separate properties. Such adverse noise and flicker would emanate over neighbors' and the towns' undeveloped rural landscapes.

Sixty-nine (69) separate comments mention how the turbines would "destroy" the "pleasant rural character", "tranquility", "peace" and "quiet" of the area, and their "idyllic pastoral life" and "pleasant rural character", and "quality of life". Peace and quiet are the very substance of rural character and residents, visitors, and tourists' expectations which people "treasure", "enjoy", "love", "moved to the country for", "have lived with for many years" "in the Enchanted Mountains of Cattaraugus County" and Allegany County.

Ninety-three (93) individuals' comments on the DMM directly mentioned the "affront", "attack", "dismissal" of the rural beautiful landscape of the towns' "pristine" open fields, agriculture, forests, grasslands, wetlands, lakes, streams, and recreational pursuits crucial to their "sense of place", "enchanted forests" and the very "reason for living here" and "reason for moving here".

Similarly, Forty-nine (49) comments specifically referred to the "destruction", "obliteration", "impairment" and "radical adverse change" that the "eyesore" structures would make to the view or viewscape, the "reason we live here". This includes "huge disturbance" to the open sky during the day, and at night, what with blinking lights "disrupting" the open, night sky and view of the stars, "reasons why we live here", even if "I commute to the city for employment". The "commute is well worth having the open views." "We fear the loss of our amazing views and the

natural setting which bring joy to mother, me, my children and will bring to generations to come."

Fifty-two (52) separate individuals' comments extol the prevalence of many different species of animals and birds, and say that the presence of undisturbed wildlife is "central" to the rural community character, and is much the reason "why we live here" and/or engage in "recreational", "hunting", "fishing", "birdwatching", and "hiking" in the area, as full-time residents, visitors, seasonal residents, or tourists.

Thirty (30) individuals referred to the tourist and recreational activities that also draw non-residents to the area and say that if the windmills were to be constructed, that many of the wildlife- oriented tourists, visitors, hunters, and seasonal residents would no longer come to the area.

The presence of significant wildlife and birds of various species, including eagles, would diminish along with "our sense of community with wildlife" which is "integral" to our rural lifestyles and community.

... several mentioned that commuters and new farmers or homesteaders would no longer want to live in the community and thus the townships would lose population and taxpayer revenue, with "long-term economic loss to our community."

In a comment representing twenty-two (22) Amish families in Farmersville, the Amish farmers and businesses fear that they would not be able to build structures on much of their property and/or buy adjacent or nearby properties for expansion of farms since setback distances do not take into account potential building on one's own property or newly purchased property. And quite significantly, for the Swartzentruber Amish in Farmersville, the proposed wind turbines are affronts to their religion and religious practices.

Conclusion

Upstate communities have been seriously harmed by the renewable energy facility siting process. It is our resources, both natural and financial, that are being sacrificed on the altar of the CLCPA. We are being colonized in the name of renewable siting, it is crystal clear to any logical thinking and reading member of the public that the facilities being certificated will not be able to help downstate become less fossil fuel dependent due to capacity constraints and transmission inadequacies. Despite all of the energy and resources poured into siting proceedings, and all of the evidence presented in those proceedings about the disproportionate impacts such facilities have on the most critical resources of the upstate host communities, the concerns of these communities have been largely ignored by New York State in its Sisyphean march towards fulfilling the goals of the CLCPA.

At a meeting of the Independent Power Producers of New York, Public Service Commission ("PSC") then Chairman John Rhodes related that New York State was not going to "force" wind projects on "unwilling" rural communities. He further stated that "Article 10 is "not a stacked process" against host communities, and then he committed that "not under this governor are we going to force people in a police state mode to do anything." Alle-Catt was a test of Chairman Rhode's stated commitment not to force unwanted projects on unwilling communities. New York State failed that test. Notably, Alle-Catt and other large-scale wind and solar projects that have been certificated in the Article 10 process and now the ORES process, stand for the truth that Article 10, is, in fact, a stacked process—an *unfair* process that favors project applicants and disfavors citizens and communities opposed to such projects on reasonable grounds. Rural upstate New York communities must be permitted to decide for themselves whether to accept solar and wind developer compensation in exchange for accepting a project's burdens and financial benefits. Communities that choose to preserve their landscapes, land use plans and environmental amenities – the character of the community – should be honored, not ground into submission.

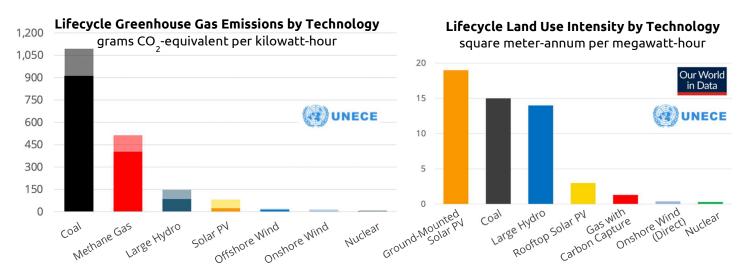
Solar and wind cannot decarbonize New York. Nuclear power can decarbonize New York's electric system. Indeed, there is no other way to do so with current technology. Our failure to commit to effective decarbonization means we squander our initial efforts in favor of renewable technologies that take just as long to develop, site, approve, and construct but cannot provide substantial clean and reliable energy, and require fossil-fueled backup power plants to be utilized. We could cover a million acres of NY farmland and forest with panels and turbines and fail to shut down gas plants/address climate change, or we could cover a thousand acres with nuclear power plants and solve our energy problems. No doubt, future technologies will be more effective. But the state government's continued neglect of current and now emerging advanced nuclear technology in favor of solar and wind is unreasonable and undermines the public's confidence in its ability to deliver a carbon free energy future.

Sincerely,

s/Gary Abraham, Esq. s/Ginger Schroder, Esq. *Founding Members*



Electricity Footprint: How Sources Compare

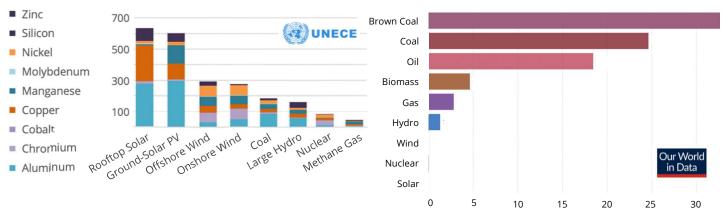


Lifecycle Select Materials Use by Technology

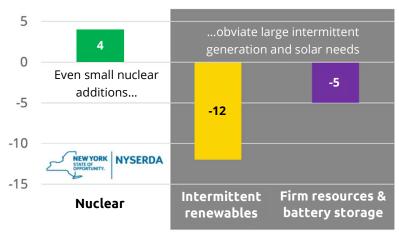
grams per megawatt-hour

Safety by Technology

deaths from accidents & air pollution per terawatt-hour



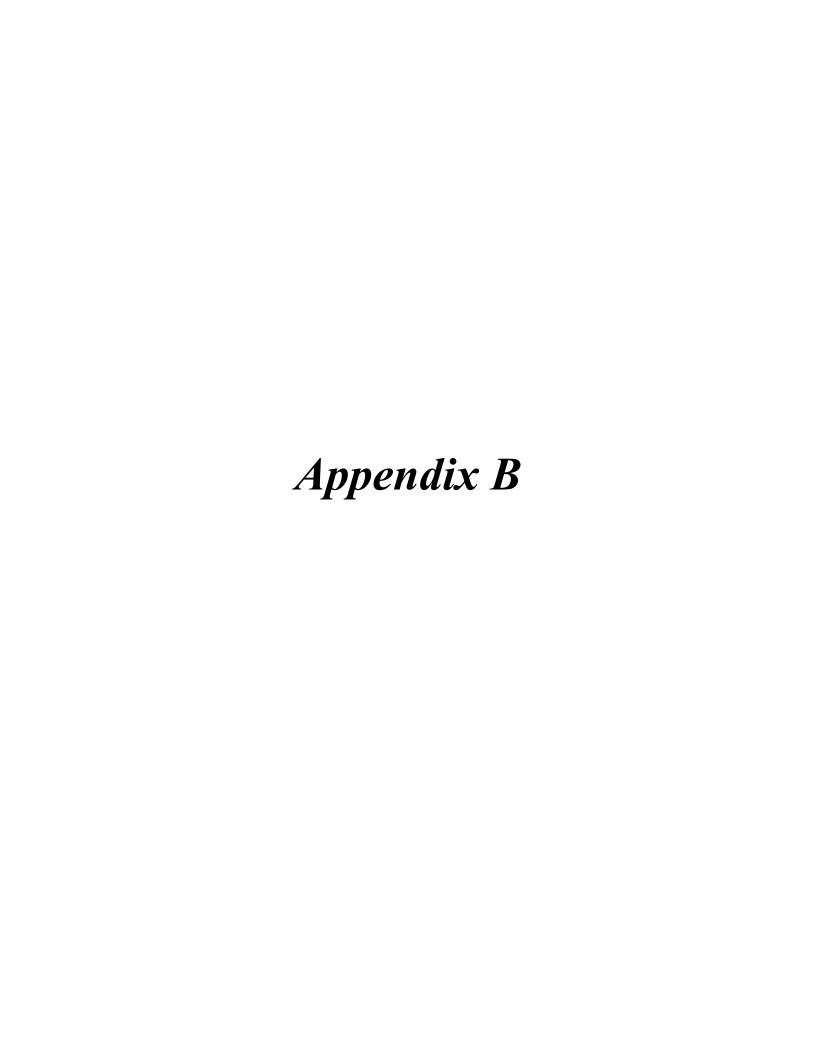
Key Findings for Climate Planning: Adding Nuclear Saves Money, Resources, and Land generation capacity (megawatt hours)



Beyond the social and environmental impacts of individual energy sources, integrating different types of carbon-free electricity incur varied grid-level costs. Firm resources — generators able to provide power on-demand regardless of the time of day or weather — like nuclear and hydro do not need extensive storage, transmission, and backup generation to ensure system reliability. System-level costs increase near-exponentially at high penetration levels of intermittent sources like solar and wind.

References

Sources: United Nations ECE. *Life Cycle Assessment of Electricity Generation Options*. March 2022 Our World in Data. *What are the safest and cleanest sources of energy?*New York State Energy Research and Development Authority. *Climate Action Council Meeting Presentation*. Nov 2022.



ANDREW M. CUOMO Governor **ERIK KULLESEID**Acting Commissioner

March 22, 2019

Eric Miller Invenergy 120 North Lee Street Falls Church, VA 22046 (via email)

Re: ACE/PSC

Alle-Catt Wind Farm/124 Turbines/593 Feet/380 MW

Centerville & Rushford, Allegany County; Farmersville, Freedom & Yorkshire, Cattaraugus

County; Arcade, Wyoming County

17PR06180

Dear Mr. Miller:

Thank you for your ongoing consultation with the NYSHPO on behalf of Invenergy. We continue to review this undertaking in accordance with Section 106 of the National Historic Preservation Act of 1966.

These comments are those of the SHPO and relate only to Historic/Cultural resources. They do not include potential environmental impacts to New York State Parkland that may be involved in or near your project. Such impacts must be considered as part of the environmental review of the project pursuant to the National Environmental Policy Act and/or the State Environmental Quality Review Act (New York Environmental Conservation Law Article 8)

Our office has concluded its review of the submitted Phase IB archaeological survey report completed by Panamerican Consultants and submitted last month. Our comments relating to archaeological issues at the project site were sent to you by letter dated March 14. Our letter indicated that no additional archaeological survey work would be required if the identified sites could be avoided.

Regarding above ground historic resources, our office received the Architectural Resources Survey (November 2018) prepared by Panamerican Consultants. This documentation reviewed more than 600 properties within the identified Area of Potential Effect (APE). The survey area includes the National Register of Historic Preservation listed Franklin Park Historic District, the Attica & Arcade Railroad (and station) and 8 other individually listed resources. In addition, the NYSHPO identified the Chestnut Street-Maple Avenue District, the Sandy Hubbard Cabins Historic District Study Area and 257 individual properties that are eligible for inclusion in the National Register of Historic Places. A full list of evaluated resources is attached to this letter as Appendix A.

The listed and eligible resources identified in the survey report are diverse in both nature and their physical settings. Properties that will be in the view shed of the project include those in established village/hamlet settings as well as resources that occupy open rural agricultural settings. With few exceptions, the scale of the building stock is limited to the height of single and

two-story residential, commercial and agricultural buildings with few non-agricultural elements breaking the treetops in this sparsely populated area.

Although the full extent of potential impacts from the proposed undertaking cannot be fully assessed, the NYSHPO believes that sufficient information does exist to determine that the undertaking will have an *Adverse Effect* on cultural resources. The introduction of the sleek, ultramodern, approximately 590-foot tall kinetic wind turbines (up to 124 proposed) throughout this scenic landscape forever alters and changes the rural setting, which itself is a significant element in much of the survey area and serves as the backdrop for the architectural, cultural and scenic tourism heritage of these communities.

It should also be noted that this project is the latest of several wind generation projects to be constructed in this region and the cumulative effects of adding additional turbines to this area must be considered. We note that the proposed turbines for this project will be roughly one-third taller than those used in the surrounding three wind power projects. At nearly 55-stories tall, the new units associated with this undertaking will be unprecedented in scale.

At this point in time we have concluded our evaluation of eligible resources and the potential impacts to those resources associated with this project. We believe it is a reasonable next step to progress to the development of appropriate mitigation to offset the visual impacts associated with this undertaking. The recently submitted survey report included a section relating to generic project mitigation options. This information is consistent with previous guidance provided by the NYSHPO and should serve as a reasonable template for ongoing Section 106 consultation relating to this undertaking.

Depending upon the number of affected resources, we generally recommend a mitigation fund of between \$1,500 to \$2,000 per turbine unit or megawatt, whichever is greater, as a starting point for the consultation.

The next step in this process will be for the U.S. Army Corps of Engineers to review this effect finding and to determine how best to proceed under Section 106.

At this point in time the NYSHPO has no further comments on the submitted report. If you should have any questions, please contact me at john.bonafide@parks.ny.gov or (518) 268-2166.

Sincerely.

John A. Bonafide

Director,

Technical Preservation Services Bureau Agency Historic Preservation Officer

cc: Kevin Bruce, USACE (via CRIS email)
Andrew Davis. DPS (via CRIS email)

Christine Longiaru, Panamerican Consultants (via CRIS email)

Robert Hanley, Panamerican Consultants (via CRIS email)

att: Appendix A-Resource Assessment (11 Pages)

APPENDIX A

APPENDIX A	Pasauros Nama	Street No.	Street Name	Location	County	2018 Survey	Comments	SHPO	Toblo
	Resource Name	Street No.		Location	County	Recommendation	Comments		Table
00312.000002	Crawford Cabin, ca. 1806 log building		Crawford Creek Rd; E.side, S. of McNamaraRd- on creek	Caneadea	Allegany	Undetermined	No street address/ location point in CRIS	Undetermined	4.3
00312.000004	BIN 2214800, Whipple Truss Through Bridge (1887)		Lattice Bridge Rd overGenesee River	Caneadea	Allegany	Undetermined.Not in nationalbridge inventory	AKA Genesee River Bridge/ Hume Bridge. Closed to all traffic	Undetermined	4.3
00312.000051	Residence, Queen Anne	9705	NY 19	Houghton (h), Canadea	Allegany	n/a	Eligible	Do Not Concur	4.2
00312.000052	Mt Pleasant Cemetery		NY 19, W. Side N. of Sandy Hill Rd	Houghton, Canad	iea		Eligible	Concur	4.2
00313.000002	Clinton Wolfer Farm, ca.		Ballard Rd	Centerville	Allegany	Not Eligible	Lacks sufficient integrity to meet NRHP	Concur	4.3
00313.000003	1870 Dairy Farm, ca. 1917		West Rushford Rd	Centerville	Allegany	Undetermined	riteria No street address or location point in CRIS	Undetermined	4.3
00313.000006	Sears Residence (farm w/cemetery)	10125	West Rushford Rd	Centerville	Allegany	Undetermined	Loss of integrity	Not NRE	4.3
00313.000009	Centerville Town Hall	10965	Rushford Rd /CR36	Centerville (h), Centerville	Allegany	Listed	No location point or NRHP form in CRIS.	Listed (I)	4.1
	Residential ca.1880	11716	North Hill Rd	Centerville	Allegany	Eligible	No location point in CRIS.	Eligible	4.1
00313.000012	Cadwell's Corners Cemetery		Washburn Rd	Centerville	Allegany	Eligible	No location point in CRIS. USN 00313.000011 is the same resource;	Eligible	4.1
00313.000013	Bates Cemetery		Bates Rd; E. side,S. of Buffalo Rd	Centerville	Allegany	Eligible	identified as "Archaeology" type in CRIS. No location point in CRIS.	Eligible	4.1
00313.000014	County Line Cemetery		Findley Rd; SEC atCounty Line Rd	Centerville	Allegany	Eligible	No location point in CRIS.	Eligible	4.1
00313.000015	Rogers Cemetery		Rogers Rd; W.side, SE of BallardRd	Centerville	Allegany	Eligible	No location point in CRIS.	Eligible	4.1
	Springdale Farm	10943	Rushford Rd	Centerville	Allegany	Eligible	No location point in CRIS.	Eligible	4.1
00313.000017	Centerville Cemetery		CR 3/Buffalo Rd; N.side, approx. 0.2 mi W.of N. Hill Rd	Centerville (h), Centerville	Allegany	Undetermined	Previously surveyed by Panamerican	NRE	4.3
00313.000018	Residence, Greek Revival, side-gabled subtype, ca. 1840	9026	CR 3/Buffalo Rd	Centerville (h), Centerville	Allegany	Undetermined	Previously surveyed by Panamerican	NRE	4.3
00313.000019	Residence, ca.1850/1880	9355	CR 3/Buffalo Rd	Centerville (h), Centerville	Allegany	Undetermined	Previously surveyed by Panamerican	Not NRE	4.3
00313.000020	Residence, Greek Revival, gable front w/side wings subtype	10861	Fairview Rd	Centerville (h), Centerville	Allegany	Undetermined	Previously surveyed by Panamerican	NRE	4.3
00313.000021	Residence, Queen Anne, ca. 1880	11019	North Hill Rd	Centerville (h), Centerville	Allegany	Undetermined	Previously surveyed by Panamerican	NRE	4.3
00313.000022	Centerville Methodist Church, ca. 1880	11017	Pike Rd	Centerville (h), Centerville	Allegany	Undetermined	Previously surveyed by Panamerican	NRE	4.3
00313.000023	Residence, Greek Revival	11023	Pike Rd	Centerville (h),	Allegany	Undetermined	Previously surveyed by Panamerican	Not NRE	4.3
00313.000024	Center Vu Farm, Queen Anne Farmhouse	11103	Pike Rd	Centerville Centerville (h), Centerville	Allegany	Undetermined	Previously surveyed by Panamerican	NRE	4.3
00313.000025	Residence, Greek Revival, gable front w/side wings subtype	11207	Pike Rd	Centerville (h), Centerville	Allegany	Undetermined	Previously surveyed by Panamerican	Not NRE	4.3
00313.000026	Centerville Passenger Station (commercial, Uncle Tom's Kabin)	10985	Rushford Rd/ CR 3	Centerville (h), Centerville	Allegany	Undetermined	Previously surveyed by Panamerican	Not NRE	4.3
00313.000027	Dairy farm: ca. 1840 Greek Revival dwelling and farm	10886	Rushford Rd	Centerville (h), Centerville	Allegany	Undetermined	Previously surveyed by Panamerican	NRE	4.3
00313.000028	Centerville Memorial Fire Station, ca. 1945	8936	Rushford Rd	Centerville (h), Centerville	Allegany	Undetermined	Previously surveyed by Panamerican	Not NRE	4.3
00313.000029	Residence	10908 (10980 - CRIS)	Rushford Rd/ CR 36	Centerville	Allegany	Undetermined	Previously surveyed by Panamerican	Not NRE	4.3
00313.000030	Higgins Wesleyan Church, ca. 1880	8222	Higgins Creek Rd	Centerville	Allegany	Undetermined	Previously surveyed by Panamerican	Undetermined	4.3
00313.000031	Residence/parsonage, vernacular, ca. 1890	8221	Higgins Creek Rd	Centerville	Allegany	Undetermined	Previously surveyed by Panamerican.	Undetermined	4.3
00313.000032	Byington, late 19th c. farmhouse	10260	Fairview Rd	Centerville	Allegany	Not Eligible	Lacks sufficient integrity to meet NRHP	Concur	4.3
00313.000034	Residence, late 19th c.	8501	Ballard Rd	Centerville	Allegany	Not Eligible	Lacks sufficient integrity to meet NRHP	Concur	4.3
00320.000001	Sanford Store, ca. 1878		CR 23; W. side at CR19	Hume	Allegany	Undetermined	criteria No street address/ location point in CRIS	Undetermined	4.3
00320.000003	Claybed Rd Bridge over		Claybed Rd	Hume	Allegany	Not Eligible-	Demolished	Concur	4.3
00320.000004	Genesee River CR 4 Bridge / Demolished - CR 4		CR 4	Hume	Allegany	Demolished. Not Eligible- Demolished	Current bridge built in 1980-Not NRE	Concur	4.3
00320.000005	Wiscoy Hydroelectric Station #170		Wiscoy Rd/ R 27; onS. side of WiscoyCreek	Hume	Allegany	Undetermined	No street address/ location point in CRIS		4.3
00320.000028	Fleck Farm, Craftsman Farmhouse		Armison Rd	Hume	Allegany	Not Eligible	Lacks sufficient integrity to meet NRHP criteria	Concur	4.3
00320.000039	Residential, ca. 1900	11575	Flanagan Rd	Hume	Allegany	Undetermined	No location point in CRIS. Previously surveyed by Panamerican	Undetermined	4.3
00320.000040	Residence, cottage, ca. 1930	7952	Higgins Rd	Hume	Allegany	Undetermined	No location point in CRIS. Previously	Not NRE	4.3
00320.000041	Residential, Federal/ Italianate, ca.1830/1870	11012	NY 19	Hume	Allegany	Undetermined	surveyed by Panamerican No location point in CRIS. Previously surveyed by Panamerican	Not NRE	4.3
00320.000042	Residential, Dutch Colonial Revival, ca. 1930	11080	NY 19	Hume	Allegany	Undetermined	No location point in CRIS. Previously surveyed by Panamerican	Not NRE	4.3
00320.000045	Eleanor Smith, 7052 Liberty St, Hume	7052	Liberty Street	Hume (h), Hume	Allegany	Not Eligible	Surveyed by Panamerican Late 19th c., Folk Victorian. Does not meet NRHP criteria for individual eligibility	Concur	4.3
00320.000051	Local Bridge No.20-01/ BIN 2214740		Purdy Rd over ColdCreek	Freedom	Allegany	Not Eligible	Built 1977-Not NRE	Concur	4.3
00320.000056	Residence, Queen Anne, ca. 1913 (funeral home)	21	North Genesee St	Fillmore (v), Hume	Allegany	n/a	Eligible	Do Not Concur	4.2

1

00320.000057	Residence, Queen Anne, ca.	27	North Genesee St	Fillmore (v), Hume	Allegany	n/a	Eligible	Concur	4.2
00320.000058	1900 Residence, Queen Anne, ca.	92	West Main St	Fillmore (v), Hume	Allegany	n/a	Eligible	Concur	4.2
00320.000059	1880 St. Patrick's R.C. Church	109	West Main St	Fillmore (v), Hume	Allegany	n/a	Eligible	Concur	4.2
	St. Patrick's Holy Cross	103978	NY 19/ River Lawn Dr	Hume	Allegany	n/a	Eligible	Do Not Concur	4.2
	Cemetery Rushford Museum, ca. 1840	8982	Main St	Rushford (v),	Allegany	Undetermined	Previously surveyed by Panamerican	NRE	4.3
	Greek Revival dwelling, ca.	8945	Upper St	Rushford (v),	Allegany	Eligible		Eligible	4.1
	1840 Italianate House - A Claus,	8976	Lewellen St	Rushford (v), Rushford (v),	Allegany	Undetermined	On Upper St in CRIS. Previously surveyed	NRE	4.3
	1869 Greek Revival Side Entry - W			Rushford			by Panamerican		
	McKinny, 1869	9041	Upper St	Rushford (v), Rushford	Allegany	Not Eligible	Lacks sufficient integrity to meet NRHP criteria	Concur	4.3
	Hip Rood Greek Revival - R Boardman, 1869	9035	Upper St	Rushford (v), Rushford	Allegany	Not Eligible	Lacks sufficient integrity to meet NRHP criteria	Concur	4.3
	Side entry Greek Revival House - 'FWC', 1869	9029	Upper St	Rushford (v), Rushford	Allegany	Not Eligible	Lacks sufficient integrity to meet NRHP criteria	Concur	4.3
	Gable Front House - S Lewis, 1869	n/a	Upper St	Rushford (v), Rushford	Allegany	Not Eligible - Demolished	Demolished	Concur	4.3
	Center Entry Gable Front House - H Hyde 1869	8953	Upper St	Rushford (v), Rushford	Allegany	Not Eligible	Lacks sufficient integrity to meet NRHP criteria	Concur	4.3
00323.000017	Side Entry House - Mrs Elmer 1869	8949	Upper St	Rushford (v), Rushford	Allegany	Not Eligible	Lacks sufficient integrity to meet NRHP criteria	Concur	4.3
00323.000018	Trailer/Mobile Home	8949	Upper St	Rushford (v), Rushford	Allegany	Not Eligible - Demolished	Demolished	Concur	4.3
00323.000019	Ranch Type House	8947	Upper St	Rushford (v), Rushford	Allegany	Not Eligible	Lacks sufficient integrity to meet NRHP criteria	Concur	4.3
00323.000020	Center Entry One and Half Story House - J Robinson	8905	Upper St	Rushford (v), Rushford	Allegany	Not Eligible	Lacks sufficient integrity to meet NRHP criteria	Concur	4.3
00323.000021	1869 Split Level House	8861	Upper St	Rushford (v),	Allegany	Not Eligible	Lacks sufficient integrity to meet NRHP	Concur	4.3
				Rushford		_	criteria		
	Two Story with Paired Wings	8862	Lower St	Rushford (v), Rushford	Allegany	Not Eligible	Lacks sufficient integrity to meet NRHP criteria	Concur	4.3
	Small House	8853	Lower St	Rushford (v), Rushford	Allegany	Not Eligible - Demolished	Demolished	Concur	4.3
	Gothic Revival Type - S J Gordon 1869	8853	Upper St	Rushford (v), Rushford	Allegany	Not Eligible	Lacks sufficient integrity to meet NRHP criteria	Concur	4.3
00323.000025	Residence, ca. 1850	9094	CR 7B	Rushford (v), Rushford	Allegany	Not Eligible	Lacks sufficient integrity to meet NRHP criteria	Concur	4.3
00323.000026	Trailer	9050(?)	Upper St	Rushford (v), Rushford	Allegany	Not Eligible - Demolished	Demolished	Concur	4.3
00323.000027	Old Cheese Factory, ca.1900; Converted to residence	9050	Upper St	Rushford (v), Rushford	Allegany	Undetermined	No location point in CRIS. Previously surveyed by Panamerican	Undetermined	4.3
00323.000028	Trailer / Mobile Home	9050(?)	Upper St	Rushford (v), Rushford	Allegany	Not Eligible - Demolished	Demolished	Concur	4.3
00323.000029	One and Half Story House - Mrs Congden, 1869	9026	Upper St	Rushford (v), Rushford	Allegany	Not Eligible	Lacks sufficient integrity to meet NRHP criteria.	Concur	4.3
00323.000030	House with Wing - O Board, 1869	9016	Upper St	Rushford (v),	Allegany	Not Eligible	Lacks sufficient integrity to meet NRHP criteria.	Concur	4.3
00323.000031	Greek Revival with Off- Center Porch - A F Benson 1869	9006	Upper St	Rushford Rushford (v), Rushford	Allegany	Not Eligible - Demolished	Demolished	Concur	4.3
00323.000032	Greek Revival dwelling, ca. 1850 - photo in CRIS colonial revival house	8970	Upper St	Rushford (v), Rushford	Allegany	Not Eligible	Incorrect resource identification & address in CRIS. Form in CRIS is for #8970 Upper St, a colonial revival house. Resource lacks sufficient integrity to meet NRHP criteria	Concur	4.3
00323.000033	House – Globe Hotel Site	8968	Upper St	Rushford (v),	Allegany	Not Eligible	Lacks sufficient integrity to meet NRHP	Concur	4.3
00323.000034	Dwelling - Mrs Woodworth,	8964	Upper St	Rushford (v),	Allegany	Not Eligible	Lacks sufficient integrity to meet NRHP	Concur	4.3
00323.000035	1869 Greek Revival house, ca.	8962	Upper St	Rushford Rushford (v),	Allegany	Undetermined	No location point in CRIS. Previously	Undetermined	4.3
00323.000036	1840/1900 House – S White, 1869	8960	Upper St	Rushford Rushford (v),	Allegany	Not Eligible	surveyed by Panamerican Lacks sufficient integrity to meet NRHP	Concur	4.3
00323.000037	House – A Hubbell, 1869	8958	Upper St	Rushford Rushford (v),	Allegany	Not Eligible	criteria Lacks sufficient integrity to meet NRHP	Concur	4.3
00323.000038	Two Story House – O White,	8956	Upper St	Rushford Rushford (v),	Allegany	Not Eligible -	criteria Demolished. Garage extant.	Concur	4.3
00323.000039	1869 Greek Revival dwelling, ca.	8950	Upper St	Rushford (v),	Allegany	Demolished Undetermined	Previously surveyed by Panamerican	Not NRE	4.3
00323.000040	1850 Two Story House with Wing	8944	Upper St	Rushford (v),	Allegany	Not Eligible	Lacks sufficient integrity to meet NRHP	Concur	4.3
	or El – Mrs Bennister, 1869			Rushford		Ů	criteria		
	Ranch Type House, ca. 1960	8942	Upper St	Rushford (v), Rushford	Allegany	Not Eligible	Lacks sufficient integrity to meet NRHP Criteria. Property identified on Caneadea St in CRIS	Concur	4.3
	Queen Anne dwelling, ca. 1880	8941	Upper St	Rushford (v), Rushford	Allegany	Undetermined	No location point in CRIS. Previously surveyed by Panamerican	Not NRE	4.3
00323.000043	Two Story - J Williams, 1869	8884	County Rd 7E	Rushford (v), Rushford	Allegany	Not Eligible	Lacks sufficient integrity to meet NRHP criteria. On Upper St in CRIS	Concur	4.3
	Greek Revival dwelling, ca. 1840	9095	County Rd 7B	Rushford (v), Rushford	Allegany	Undetermined	Previously surveyed by Panamerican	NRE	4.3
00323.000045	Two Story House with Wing - W G YOUNG 1869	9091	County Rd 7B	Rushford (v), Rushford	Allegany	Not Eligible	Property identified on Allegany St in CRIS. Lacks sufficient integrity to meet NRHP criteria	Concur	4.3
00323.000050	Private Residence	8977	CR 7B	Rushford (v), Rushford	Allegany	Eligible		Eligible	4.1
00323.000051	Higgins House, ca. 1850	8965	Lower St	Rushford (v), Rushford	Allegany	Eligible		Eligible	4.1
00323.000053	Rushford Central School	9114	Upper St	Rushford (v), Rushford	Allegany	Eligible		Eligible	4.1
00323.000055	Cozynook Farm	9604	Brookside Rd	Rushford	Allegany	Undetermined	No location point in CRIS. Previously	Undetermined	4.3
00323.000056	Greek Revival dwelling; ca.	9727	Brookside Rd	Rushford	Allegany	Undetermined	Surveyed by Panamerican No location point in CRIS. Previously	Not NRE	4.3
00323.000057	1850/1910 Greek Revival dwelling; ca.	9228	East Centerville Rd	Rushford	Allegany	Undetermined	No location point in CRIS. Previously	Unevaluated	4.3
	1850						surveyed by Panamerican]	لــــــــــــــــــــــــــــــــــــــ

00000 000050	Inner MacCall Management		Home Ball E side	D. orbita and	A.II	I I I adata and	No location acietic ODIO Descionati	NDE	1.0
	James McCall Monument		Hume Rd; E. side, N.of NY 243	Rushford	Allegany	Undetermined	No location point in CRIS. Previously surveyed by Panamerican	NRE	4.3
00323.000059	Greek Revival dwelling, ca. 1850; barns and carriage barn	8475	Hume Rd (Podunque Road)	Rushford	Allegany	Undetermined	No location point in CRIS. Previously surveyed by Panamerican	Unevaluated	4.3
00323.000060	Rushford Depot; ca. 1906	9047	Lake Rd	Rushford	Allegany	Undetermined	No location point in CRIS. Previously surveyed by Panamerican	Unevaluated	4.3
00323.000061	Italianate dwelling, ca. 1870	9303	NY 243	Rushford	Allegany	Undetermined	No location point in CRIS. Previously surveyed by Panamerican	NRE	4.3
00323.000062	Greek Revival dwelling, ca. 1840/District 5 Schoohouse	9408	NY 98 (s/b Route 243)	Rushford	Allegany	Undetermined	No location point in CRIS. Previously surveyed by Panamerican	NRE	4.3
00323.000063	Podonque Cemetery, ca.		Podonque Rd	Rushford	Allegany	Undetermined	No location point in CRIS. Previously	Undetermined	4.3
00323.000064	Pinewoods District 3, ca.	8036	Sandhill Rd	Rushford	Allegany	Undetermined	surveyed by Panamerican Previously surveyed by Panamerican	NRE	4.3
00323.000065	1927 Greek Revival dwelling, ca.	9020	Taylor Hill Rd	Rushford	Allegany	Undetermined	Previously surveyed by Panamerican	Not NRE	4.3
00323.000066	1850; farm outbuildings Vernacular dwelling, ca. 1900	9081	Vandusen Rd	Rushford	Allegany	Undetermined	Previously surveyed by Panamerican	Undetermined	4.3
00323.000067	Klartag Farm; Queen Anne	9362	West Branch Rd	Rushford	Allegany	Undetermined	Previously surveyed by Panamerican	Undetermined	4.3
00323.000068	dwelling, ca. 1900 Italianate dwelling, ca. 1870	8160	CR 46	Rushford	Allegany	Undetermined	No location point in CRIS. Previously	Undetermined	4.3
00323.000069	Hardy's Corners Cemetery, ca. 1840 - Hardy's Corner Rd		Hardy's Corners Rd	Hardy's Corners (h), Rushford	Allegany	Undetermined	surveyed by Panamerican No location point in CRIS. Previously surveyed by Panamerican	Undetermined	4.3
00323.000070	Greek Revival dwelling, ca.	9756	Hardy's Corners Rd	Hardy's Corners	Allegany	Undetermined	No location point in CRIS. Previously	Not NRE	4.3
00323.000071	1840 Queen Anne dwelling, ca.	9838	Hardy's Corners Rd	(h), Rushford Hardy's Corners	Allegany	Undetermined	surveyed by Panamerican No location point in CRIS. Previously	Undetermined	4.3
00323.000072	1890 First Burying Ground, ca.		Brooks Ave	(h), Rushford Rushford	Allegany	Undetermined	surveyed by Panamerican No location point in CRIS. Previously	Undetermined	4.3
00323.000073	1820-present Greek Revival dwelling, ca.	9053	Brooks Ave	Rushford (v),	Allegany	Undetermined	surveyed by Panamerican Previously surveyed by Panamerican	NRE	4.3
00323.000074	1840 Greek Revival dwelling, ca.	9057	Brooks Ave	Rushford (v),	Allegany	Undetermined	Previously surveyed by Panamerican	NRE	4.3
	1840 Garage, ca. 1940	9005	Buffalo St	Rushford (v),	Allegany	Undetermined	Previously surveyed by Panamerican	Undetermined	4.3
	Greek Revival dwelling, ca.	9011	Buffalo St	Rushford (v),	Allegany	Undetermined	Previously surveyed by Panamerican	Not NRE	4.3
	1840 Greek Revival dwelling, ca.	9012	Buffalo St	Rushford (v),	Allegany	Undetermined	Previously surveyed by Panamerican	Not NRE	4.3
	1840 Federal dwelling, ca. 1850	9028	Buffalo St	Rushford (v),		Undetermined	No location point in CRIS. Previously	NRE	4.3
	Greek Revival dwelling, ca.	9033	Buffalo St	Rushford	Allegany	Undetermined	surveyed by Panamerican	Unevaluated	
	1840			Rushford (v), Rushford	Allegany		Previously surveyed by Panamerican		4.3
00323.000081	Greek Revival dwelling, ca. 1850	9035	Buffalo St	Rushford (v), Rushford	Allegany	Undetermined	Previously surveyed by Panamerican	Unevaluated	4.3
	Greek Revival dwelling, ca. 1850	9036	Buffalo St	Rushford (v), Rushford	Allegany	Undetermined	Previously surveyed by Panamerican	Not NRE	4.3
00323.000083	Former Auto Service Station, ca. 1930	9054	Buffalo St	Rushford (v), Rushford	Allegany	Undetermined	Previously surveyed by Panamerican	Unevaluated	4.3
00323.000084	Free Methodist Church, ca. 1840	9031	Church St	Rushford (v), Rushford	Allegany	Undetermined	Previously surveyed by Panamerican	NRE	4.3
00323.000085	Folk Victorian dwelling, ca. 1900	9037	Church St	Rushford (v), Rushford	Allegany	Undetermined	Previously surveyed by Panamerican	Not NRE	4.3
00323.000086	Queen Anne dwelling, ca. 1840/1880	9043	Church St	Rushford (v), Rushford	Allegany	Undetermined	Previously surveyed by Panamerican	Not NRE	4.3
00323.000087	Greek Revival dwelling, ca. 1840	9099	Gordonville Rd	Rushford (v), Rushford	Allegany	Undetermined	Previously surveyed by Panamerican	Not NRE	4.3
00323.000088	Greek Revival dwelling, ca. 1850	9118	Gordonville Rd	Rushford (v), Rushford	Allegany	Undetermined	Previously surveyed by Panamerican	Not NRE	4.3
00323.000089	Greek Revival dwelling, ca. 1830	9145	Gordonville Rd	Rushford (v), Rushford	Allegany	Undetermined	Previously surveyed by Panamerican	Not NRE	4.3
00323.000090	Tarbell House; Italianate, ca. 1860	9094	Hardy's Corners Rd	Rushford (v), Rushford	Allegany	Undetermined	Previously surveyed by Panamerican	Unevaluated	4.3
00323.000091	Italianate dwelling, ca. 1870	9109	Hardy's Corners Rd	Rushford (v), Rushford	Allegany	Undetermined	Previously surveyed by Panamerican	Unevaluated	4.3
00323.000092	Rushford Cemetery, ca. 1818-present		Lewellen St	Rushford (v), Rushford	Allegany	Undetermined	No location point in CRIS. Previously surveyed by Panamerican	NRE	4.3
00323.000093	Federal dwelling, ca. 1850	8976	Lewellen St	Rushford (v), Rushford	Allegany	Undetermined	Previously surveyed by Panamerican	Dup USN see 00323.000010	4.3
00323.000094	Craftsman dwelling, ca. 1915	8988	Lewellen St	Rushford (v), Rushford	Allegany	Undetermined	Previously surveyed by Panamerican	NRE	4.3
00323.000095	Italianate dwelling, ca. 1870	8885	Lower St	Rushford (v),	Allegany	Undetermined	Previously surveyed by Panamerican	Dup USN See	4.3
00323.000096	Queen Anne dwelling, ca.	8897	Lower St	Rushford (v),	Allegany	Undetermined	Previously surveyed by Panamerican	00323.000046 Undetermined	4.3
00323.000097	1890 Greek Revival dwelling, ca.	8917	Lower St	Rushford (v),	Allegany	Undetermined	Previously surveyed by Panamerican	Not NRE	4.3
00323.000098	1840 Italianate dwelling, ca. 1870	8923	Lower St	Rushford (v),	Allegany	Undetermined	Previously surveyed by Panamerican	Not NRE	4.3
00323.000099	Greek Revival dwelling, ca.	8927	Lower St	Rushford Rushford (v),	Allegany	Undetermined	Previously surveyed by Panamerican	Not NRE	4.3
00323.000100	1850 Greek Revival dwelling, ca.	8928	Lower St	Rushford Rushford (v),	Allegany	Undetermined	Previously surveyed by Panamerican	Demolished-Not	4.3
00323.000101	1850 Gothic Revival dwelling, ca.	8935	Lower St	Rushford (v),	Allegany	Undetermined	Previously surveyed by Panamerican	NRE NRE	4.3
00323.000104	1860 Vernacular dwelling, ca. 1900	8974	Main St	Rushford (v),	Allegany	Undetermined	Previously surveyed by Panamerican	NRE	4.3
	Rushford United Methodist	8985	Main St	Rushford (v),	Allegany	Undetermined	Previously surveyed by Panamerican	Not NRE	4.3
	Church, ca. 1949 Greek Revival dwelling, ca.	8986	Main St	Rushford (v),	Allegany	Undetermined	Previously surveyed by Panamerican	Not NRE	4.3
	1840 Rushford Grange 1004, ca.	8988	Main St	Rushford (v), Rushford (v),	Allegany	Undetermined	Previously surveyed by Panamerican	NRE	4.3
	1840 Rushford Town Hall, ca.	8999	Main St	Rushford (v),	Allegany	Undetermined	Previously surveyed by Panamerican	Not NRE	4.3
	1959 Greek Revival dwelling, ca.	9002	Main St	Rushford (v), Rushford (v),	Allegany	Undetermined	Previously surveyed by Panamerican	Not NRE	4.3
00020.000109	1850	9002	main ot	Rushford (v),	Allegally	Ondetermined	i icelously surveyed by Fallattiencall	NOUNINE	4.3

						1			
	Gothic Revival dwelling, ca. 1860	9004	Main St	Rushford (v), Rushford	Allegany	Undetermined	Previously surveyed by Panamerican	Not NRE	4.3
00323.000111	Rushford Spectator Building, ca. 1878	9007	Main St	Rushford (v), Rushford	Allegany	Undetermined	Previously surveyed by Panamerican	Not NRE	4.3
00323.000112	Converted Barn, ca. 1900	9008	Main St	Rushford (v), Rushford	Allegany	Undetermined	Previously surveyed by Panamerican	Undetermined	4.3
00323.000113	Rushford Baptist Church, ca. 1850	9016	Main St	Rushford (v), Rushford	Allegany	Undetermined	Previously surveyed by Panamerican	Undetermined	4.3
00323.000114	Greek Revival dwelling, ca. 1830; Carriage House	9021	Main St	Rushford (v), Rushford	Allegany	Undetermined	Previously surveyed by Panamerican	Not NRE	4.3
00323.000115	Greek Revival dwelling, ca. 1830	9025	Main St	Rushford (v), Rushford	Allegany	Undetermined	Previously surveyed by Panamerican	NRE	4.3
00323.000116	Italianate dwelling, ca. 1870	9028	Main St	Rushford (v),	Allegany	Undetermined	Previously surveyed by Panamerican	Not Nre	4.3
00323.000117	Corner Market Deli, ca. 1900	9033	Main St	Rushford Rushford (v),	Allegany	Undetermined	Previously surveyed by Panamerican	Not NRE	4.3
00323.000119	Italianate farmhouse, ca.	8859	NY 243	Rushford (v),	Allegany	Undetermined	Previously surveyed by Panamerican	NRE	4.3
00323.000120	1844/1870 Colonial Revival dwelling, ca.	8927	Upper St	Rushford (v),	Allegany	Undetermined	Previously surveyed by Panamerican	Not NRE	4.3
00323.000121	1915 Vernacular dwelling, ca. 1830	8931	Upper St	Rushford (v),	Allegany	Undetermined	Previously surveyed by Panamerican	Not NRE	4.3
00323.000122	Folk Victorian dwelling, ca.	8935	Upper St	Rushford Rushford (v),	Allegany	Undetermined	Previously surveyed by Panamerican	Undetermined	4.3
00323.000123	1890 Folk Victorian house, ca.	9051	West Main St	Rushford Rushford (v),	Allegany	Undetermined	Previously surveyed by Panamerican	Undetermined	4.3
00323.000124	1870 Gothic Revival house, ca.	9047	West Main St	Rushford Rushford (v),	Allegany	Undetermined	Previously surveyed by Panamerican	Not NRE	4.3
00323.000125	1850 Greek Revival house, ca.	9058	West Main St	Rushford Rushford (v),	Allegany	Undetermined	Previously surveyed by Panamerican	Not NRE	4.3
00323.000126	1850 Greek Revival house, ca.	9062	West Main St	Rushford Rushford (v),	Allegany	Undetermined	Previously surveyed by Panamerican	Not NRE	4.3
00323.000127	1850 Greek Revival with	9074	West Main St	Rushford (v),	Allegany	Undetermined	Previously surveyed by Panamerican	Not NRE	4.3
	Craftsman updates, ca. 1850			Rushford					
00323.000128	Rushford Legion Park, ca. 1930	9088	West Main St	Rushford (v), Rushford	Allegany	Undetermined	Previously surveyed by Panamerican	Undetermined	4.3
00323.000129	Queen Anne dwelling, ca. 1900	9095	West Main St	Rushford (v), Rushford	Allegany	Undetermined	Previously surveyed by Panamerican	Undetermined	4.3
00323.000130	Colonial Revival house, ca. 1950	8802	Balcom Beach Rd	Rushford (v), Rushford	Allegany	Undetermined	Previously surveyed by Panamerican	Undetermined	4.3
00323.000131	Bungalow, ca. 1940	8207	Elmwood Dr	Rushford (v),	Allegany	Undetermined	Previously surveyed by Panamerican	Undetermined	4.3
00323.000133	Bungalow, ca. 1940	8144	Lakeshore Dr	Rushford (v),	Allegany	Undetermined	Previously surveyed by Panamerican	Undetermined	4.3
00323.000134	Bungalow, ca. 1940	8146	Lakeshore Dr	Rushford (v),	Allegany	Undetermined	Previously surveyed by Panamerican	Undetermined	4.3
00323.000135	Bungalow, ca. 1940	8148	Lakeshore Dr	Rushford (v),	Allegany	Undetermined	Previously surveyed by Panamerican	Undetermined	4.3
00323.000136	Bungalow, ca. 1950	8166	Lakeshore Dr	Rushford Rushford (v),	Allegany	Undetermined	Previously surveyed by Panamerican	Undetermined	4.3
00323.000137	Sandy Hubbard Cabin, ca.	8176	Lakeshore Dr	Rushford Rushford (v),	Allegany	Undetermined	Previously surveyed by Panamerican	NRE/HD	4.3
00323.000138	1932 Craftsman cottage, ca. 1940	8178	Lakeshore Dr	Rushford Rushford (v),	Allegany	Undetermined	Previously surveyed by Panamerican	Undetermined	4.3
00323.000140	Sandy Hubbard Cabin, ca.	8194	Lakeshore Dr	Rushford Rushford (v),	Allegany	Undetermined	Previously surveyed by Panamerican	NRE/HD	4.3
00323.000141	1940 Sandy Hubbard Cabin, ca.	8202	Lakeshore Dr	Rushford Rushford (v),	Allegany	Undetermined	Previously surveyed by Panamerican	NRE/HD	4.3
00323.000142	1940 Sandy Hubbard Cabin, ca.	8203	Lakeshore Dr	Rushford Rushford (v),	Allegany	Undetermined	Previously surveyed by Panamerican	NRE/HD	4.3
00323.000143	1940 Sandy Hubbard Cabin, ca.	8204	Lakeshore Dr	Rushford Rushford (v),	Allegany	Undetermined	Previously surveyed by Panamerican	NRE/HD	4.3
00323.000144	1939 Sandy Hubbard Cabin, ca.	8206	Lakeshore Dr	Rushford (v),	Allegany	Undetermined	Previously surveyed by Panamerican	NRE/HD	4.3
	1938 Sandy Hubbard Cabin, ca.	8208	Lakeshore Dr	Rushford (v),	Allegany	Undetermined	Previously surveyed by Panamerican	NRE/HD	4.3
00323.000146	1938 Sandy Hubbard Cabin, ca.	8218	Lakeshore Dr	Rushford (v),	Allegany	Undetermined	Previously surveyed by Panamerican	NRE/HD	4.3
00323.000147	1940 Sandy Hubbard Cabin, ca.	8236	Lakeshore Dr	Rushford (v),	Allegany	Undetermined	No location point in CRIS. Previously	NRE/HD	4.3
	1930 Folk Victorian cabin, ca.	8208	Parkside Dr	Rushford (v), Rushford (v),	Allegany	Undetermined	surveyed by Panamerican No location point in CRIS. Previously	Not NRE	4.3
	1940 Bungalow, ca. 1940	8138	Weiser Dr	Rushford (v), Rushford (v),	Allegany	Undetermined	surveyed by Panamerican Previously surveyed by Panamerican	Not NRE	4.3
	Sandy Hubbard Cabin, ca.	8179	Weiser Dr	Rushford (v), Rushford (v),			Previously surveyed by Panamerican	NRE/HD	4.3
	1940			Rushford	Allegany	Undetermined			
	Ranch house, ca. 1940	8188	Weiser Dr	Rushford (v), Rushford	Allegany	Undetermined	Previously surveyed by Panamerican	Not NRE	4.3
	Bungalow, ca. 1940	8216	Woodside Dr	Rushford (v), Rushford	Allegany	Undetermined	Previously surveyed by Panamerican	Undetermined	4.3
00323.000157	Sandy Hubbard Cabins HD Study Area		Lakeshore Dr.	Rushford (v), Rushford	Allegany		Newly Created HD Study Area	NRE/HD	4.3
00349.000002	Commercial building, frame, 3-story	10	West Main St	Fillmore (v) Hume	Allegany	Eligible		Eligible	4.1
00910.00002 00910.000033	Building Residence	9454 1046	NY 98 County Rd 21/ EltonRd	Farmersville Farmersville	Cattaraugus Cattaraugus	Eligible Not Eligible	Lacks sufficient integrity to meet NRHP	Eligible Concur	4.1 4.3
00910.000034	Folk Victorian dwelling, ca.	657	Bush Hill Rd	Farmersville	Cattaraugus	Undetermined	criteria. On Upper St in CRIS No location point in CRIS. Previously	Undetermined	4.3
00910.000035	1890 Greek Revival dwelling, ca.	8145	Maple Grove Rd	Farmersville	Cattaraugus	Undetermined	surveyed by Panamerican No location point in CRIS. Previously	Undetermined	4.3
00910.000036	1850; Farm outbuildings Farmersville Cemetery, ca.	n/a	NY 98	Farmersville	Cattaraugus	Undetermined	surveyed by Panamerican No location point in CRIS. Previously	NRE	4.3
	1820-present Greek Revival dwelling, ca.	9850	NY 98	Farmersville	Cattaraugus	Undetermined	surveyed by Panamerican. Previously surveyed by Panamerican.	Not NRE	4.3
00910.000038	1850 Bungalow, ca. 1930	9944	West Branch Rd	Farmersville	Cattaraugus	Undetermined	Previously surveyed by Panamerican.	Not NRE	4.3
00910.000039	Farmersville Grange No. 1041, ca. 1915	9769	Church St	Farmersville Station (v),	Cattaraugus	Undetermined	Previously surveyed by Panamerican.	Not NRE	4.3
	10+1, ta. 1818			Farmersville					

00910.000040	Farmersville Baptist Church, ca. 1888	9791	Church St	Farmersville Station (v), Farmersville	Cattaraugus	Undetermined	Previously surveyed by Panamerican.	Not NRE	4.3
00910.000041	Colonial Revival house, ca. 1910	9871	Galen Hill Rd	Farmersville	Cattaraugus	Undetermined	Previously surveyed by Panamerican.	Not NRE	4.3
00910.000042	Craftsman house, ca. 1910	9877	Galen Hill Rd	Farmersville	Cattaraugus	Undetermined	Previously surveyed by Panamerican.	Not NRE	4.3
00910.000043	Route 98 Deli, ca. 1910	9781	NY 98	Farmersville	Cattaraugus	Undetermined	Previously surveyed by Panamerican	Not NRE	4.3
00910.000044	Baltimore and Ohio Deck	n/a	Older Hill Rd	Farmersville	Cattaraugus	Undetermined	Previously surveyed by Panamerican	Undetermined	4.3
00910.000045	Bridge, ca. 1940 Queen Anne dwelling, ca.	944	Older Hill Rd	Farmersville	Cattaraugus	Undetermined	Previously surveyed by Panamerican	Not NRE	4.3
00910.000046	1890 Old Fire Hall, ca. 1930	980	Older Hill Rd	Farmersville	Cattaraugus	Undetermined	No location point in CRIS. Previously	Demolished-Not	4.3
00910.000047	Bungalow, ca. 1920	1010	Older Hill Rd	Farmersville	Cattaraugus	Undetermined	surveyed by Panamerican No location point in CRIS. Previously	NRE Not NRE	4.3
00040 000050	Decidence Helicoete	8435	NN/ 40	F	0-#	1-	surveyed by Panamerican	0	4.0
	Residence, Italianate Ten Broeck Cemetery	0435	NY 16 NY 16; W. Side, S. of	Farmersville Farmersville	Catteraugus Catteraugus	n/a n/a	Eligible Eligible	Concur	4.2
00911.000007	Residence	23 1/2	NY 98 Church St	Franklinville (V)	Cattaraugus	Not Eligible	Lacks sufficient integrity to meet NRHP criteria. Resource located at 23 Church St. in Village of Franklinville, assigned town	Concur	4.3
00011 000033	Saint Philomena Church	26	Plymouth Ave	Franklinville (V)	Catteraugus	n/a	USN. Eligible	Concur	4.2
	Structure 8 (Ranch Style Residence)	10361	Marble Springs Rd	Freedom, CattarauguE182:E 243s	Cattaraugus	Not Eligible	Lacks sufficient integrity to meet NRHP criteria	Concur	4.3
00912.000011	Structure 10 (Ranch Style Residence)	10549	Marble Springs Rd	Freedom	Cattaraugus	Not Eligible	Lacks sufficient integrity to meet NRHP	Concur	4.3
00912.000012	Structure 11 (Ranch Style Residence)	10587	Marble Springs Rd	Freedom	Cattaraugus	Not Eligible	Built in 1972-Not NRE	Concur	4.3
00912.000013	Structure 12 (Ranch Style Residence)	10617	Marble Springs Rd	Freedom	Cattaraugus	Not Eligible	Built in 1975-Not NRE	Concur	4.3
00912.000014	Structure 13 (Former Marble	10717	Marble Springs Rd	Freedom	Cattaraugus	Not Eligible	Lacks sufficient integrity to meet NRHP	Concur	4.3
00912.000018	Farm) Structure 19 (New Ranch	11201	Marble Springs Rd	Freedom	Cattaraugus	Not Eligible	criteria Built in 1992-Not NRE	Concur	4.3
00912.000019	Style Residence) Structure 23 (Ranch Style	10774	Marble Springs Rd	Freedom	Cattaraugus	Not Eligible	Built in 1975-Not NRE	Concur	4.3
00912.000021	Residence) Structure 25 (Frame	10728	Marble Springs Rd	Freedom	Cattaraugus	Not Eligible	Built in 1983-Not NRE	Concur	4.3
00912.000022	Residence) Structure 26 (Ranch Style	10716	Marble Springs Rd	Freedom	Cattaraugus	Not eligible	Built in 1987-Not NRE	Concur	4.3
00912.000023	Residence) Structure 27 (Chalet Style	10630	Marble Springs Rd	Freedom	Cattaraugus	Not Eligible	Built in 1975-Not NRE	Concur	4.3
00912.000025	Residence) Structure 29 (Former	10336	Marble Springs Rd	Freedom	Cattaraugus	Not Eligible	Lacks sufficient integrity to meet NRHP	Concur	4.3
00912.000031	Stagecoach Stop?) Structure #1, residence,	11322	NY 98	Freedom	Cattaraugus	Not Eligible	criteria Lacks sufficient integrity to meet NRHP	Concur	4.3
00912.000032	ranch, ca. 1955 Structure #2,manufactured	11331	NY 98	Freedom	Cattaraugus	Not Eligible	criteria Less than 50 yrs	Concur	4.3
00912.000039	home Structure #10, storage	11426	NY 98	Freedom	Cattaraugus	Not Eligible	Lacks sufficient integrity to meet NRHP	Concur	4.3
00912.000047	building, ca. 1920 Structure #18, residence, ca.	11428	NY 98	Freedom	Cattaraugus	Not Eligible	criteria Lacks sufficient integrity to meet NRHP	Concur	4.3
00912.000077	1951 Structure #49, residence, ca.	11516	NY 98	Freedom	Cattaraugus	Not Eligible	criteria Lacks sufficient integrity to meet NRHP	Concur	4.3
00912.000078	1951 Structure #50, residence, ca.	11524	NY 98	Freedom	Cattaraugus	Not Eligible	criteria Lacks sufficient integrity to meet NRHP	Concur	4.3
00912.000081	1951 Structure #53, commercial	11536	NY 98	Freedom	Cattaraugus	Not Eligible	criteria Less than 50 yrs.	Concur	4.3
00912.000082	building Structures #54 and 54a	11536	NY 98	Freedom	Cattaraugus	Not Eligible-	Site of former building USN 917.000081	Concur	4.3
00912.000083	Structures #59 and 59a.	11561	NY 98	Freedom	Cattaraugus	Demolished Not Eligible	Lacks sufficient integrity to meet NRHP	Concur	4.3
00912 000086	residence, ca. late 19 th c Structure #63, gas	11595	NY 98	Freedom	Cattaraugus	Not Eligible	criteria Less than 50 yrs-Not NRE	Concur	4.3
	station/min Structures #67 and 67a,	11605	NY 98	Freedom	Cattaraugus	Not Eligible	Built in 1978-Not NRE	Concur	4.3
00912.000009	residence	11003	141 30	rreedom	Cattaraugus	Not Liigible	Built III 1970-NOT NINE	Coricui	4.5
	Structure #68, residence	11611	NY 98	Freedom	Cattaraugus	Not Eligible	Built in 1974-Not NRE	Concur	4.3
	Structure #69, residence	11619	NY 98	Freedom	Cattaraugus	Not Eligible	Built in 1975 Not NRE	Concur	4.3
	Structure #70, residence, ranch, ca. 1964	11629	NY 98	Freedom	Cattaraugus	Not Eligible	Lacks sufficient integrity to meet NRHP criteria	Concur	4.3
	Structure #71, ranch, residence, ca. 1956	11639	NY 98	Freedom	Cattaraugus	Not Eligible	Lacks sufficient integrity to meet NRHP criteria	Concur	4.3
	Structures #73 and 73a, residence, ranch, ca. 1956	11648	NY 98	Freedom	Cattaraugus	Not Eligible	Lacks sufficient integrity to meet NRHP criteria	Concur	4.3
	Structures #74 and 74a, residence, ranch, ca. 1958	11645	NY 98	Freedom	Cattaraugus	Not Eligible	Lacks sufficient integrity to meet NRHP criteria	Concur	4.3
	Structure #75, ranch residence, ca. 1960	11647	NY 98	Freedom	Cattaraugus	Not Eligible	Lacks sufficient integrity to meet NRHP criteria	Concur	4.3
	Structures #76 and 76a, residence	11654	NY 98	Freedom	Cattaraugus	Not Eligible	Built in 1989	Concur	4.3
	Structures #80 and 80a, residence, Cape Cod, ca. 1960	11664	NY 98	Freedom	Cattaraugus	Not Eligible	Lacks sufficient integrity to meet NRHP criteria.	Concur	4.3
	Structure #83, residence	11675	NY 98	Freedom	Cattaraugus	Not Eligible	Built in 1996	Concur	4.3
	Structure #84, residence	11679	NY 98	Freedom	Cattaraugus	Not Eligible	Built in 1982	Concur	4.3
	Structure #86, residence	11684	NY 98	Freedom	Cattaraugus	Not Eligible	Built in 1983	Concur	4.3
	Structure #100, residence	11717	NY 98	Freedom	Cattaraugus	Not Eligible	Built in 1981	Concur	4.3
	Structure #101, residence Structures #102 and 102a,	11727 11726	NY 98 NY 98	Freedom Freedom	Cattaraugus Cattaraugus	Not Eligible Not Eligible	Built in 1985 Built in 1981	Concur Concur	4.3
00912.000107	residence Structures #103 and 103a,	11734	NY 98	Freedom	Cattaraugus	Not Eligible	Built in 1979	Concur	4.3
00912.000108	residence Structures #110 and 110a,	11756	NY 98	Freedom	Cattaraugus	Not Eligible	Built in 1974	Concur	4.3
00912.000109	residence Structures #111 and 111a,	11762	NY 98	Freedom	Cattaraugus	Not Eligible	Built in 1972	Concur	4.3
	residence			j	-				

00912.000110	Structures #113 and 113a, residence, ca. 1900	11775	NY 98	Freedom	Cattaraugus	Not Eligible	Lacks sufficient integrity to meet NRHP criteria	Concur	4.3
00912.000111	Structure #114, residence	11770	NY 98	Freedom	Cattaraugus	Not Eligible	Built in 1990	Concur	4.3
00912.000112	Structures #115 and 115a, manufactured home	11778	NY 98	Freedom	Cattaraugus	Not Eligible	Built in 1980	Concur	4.3
00912.000114	Structure #117, residence	11791	NY 98	Freedom	Cattaraugus	Not Eligible	Built in 1972	Concur	4.3
	Structures #118 and 118a,	11794	NY 98	Freedom	Cattaraugus	Not Eligible	Less than 50 yrs	Concur	4.3
00912 000116	manufactured home Structure #121, residence,	11798	NY 98	Freedom	Cattaraugus	Not Eligible	Lacks sufficient integrity to meet NRHP	Concur	4.3
	ca. 1962				_		criteria		
00912.000117	Structure #123, residence, ca. 1959	11806	NY 98	Freedom	Cattaraugus	Not Eligible	Lacks sufficient integrity to meet NRHP criteria	Concur	4.3
00912.000118	Structure #124 and 124a,	11810	NY 98	Freedom	Cattaraugus	Not Eligible	Lacks sufficient integrity to meet NRHP	Concur	4.3
00912.000119	residence ,ca. 1959 Structure #125 and 125a,	11814	NY 98	Freedom	Cattaraugus	Not Eligible	criteria Lacks sufficient integrity to meet NRHP	Concur	4.3
00912.000120	residence ,ca. 1955 Structure #127 and 127a,	11821	NY 98	Freedom	Cattaraugus	Not Eligible	criteria Built in 1975	Concur	4.3
00912.000121	residence Structure #128, residence	11828	NY 98	Freedom	Cattaraugus	Not Eligible	Built in 1970	Concur	4.3
	Salem Church and Cemetery	11141	NY 98	Freedom	Cattaraugus	Listed	95NR00864	Listed (I)	4.1
00912.000131	Bridge 15		Swanson Hill Rd	Freedom	Cattaraugus	Not Eligible-	Demolished	Concur	4.3
00912.000133	Sandusky Cemetery, ca.		overElton Creek Cemetery Rd,south	Sandusky (h),	Cattaraugus	Demolished Eligible		Eligible	4.1
00912.000134	1850 United Methodist Church ca.	1370	side of EagleSt Eagle St	Freedom Sandusky (h),	Cattaraugus	Eligible		Eligible	4.1
	1870			Freedom	_				
	Residential ca.1910	11492	NY 98	Freedom	Cattaraugus	Eligible	No additional info (In the Control of Contro	Eligible	4.1
00912.000136		n/a	n/a	Freedom	Cattaraugus	Eligible	No additional info / location point in CRIS	Eligible	4.1
00912.000137		n/a	n/a	Freedom Freedom	Cattaraugus	Eligible	No additional info / location point in CRIS	Eligible Eligible	4.1
00912.000138		n/a	n/a		Cattaraugus	Eligible	No additional info/ location point in CRIS	Eligible	4.1 4.1
	Freedom Cemetery		Freedom Rd; SECat Osmun Rd	Freedom	Cattaraugus	Eligible		Eligible	
	Freedom Depot, ca. 1928		Osmun Rd; SEC at Freedom Rd	Freedom (h), Freedom	Cattaraugus	Eligible		Eligible	4.1
00912.000141	Freedom Baptist Church, ca. 1896	438	Freedom Rd	Freedom (h), Freedom	Cattaraugus	Eligible		Eligible	4.1
00912.000142	Residential ca.1890	343	Freedom Rd	Freedom (h), Freedom	Cattaraugus	Eligible		Eligible	4.1
00912.000143	Residential ca. 1900	1403	Eagle St	Freedom	Cattaraugus	Eligible		Eligible	4.1
00912.000144	Sandusky Baptist Church, ca.	11481	NY 98	Freedom	Cattaraugus	Eligible		Eligible	4.1
00012 000145	1850 Residential 1875	11431	NY 98	Freedom	Cattaraugus	Eligible		Eligible	4.1
	Residential 1850	11473	NY 98	Freedom	Cattaraugus	Eligible		Eligible	4.1
	Residential ca. 1850- 1870	11493	NY 98	Freedom	Cattaraugus	Eligible		Eligible	4.1
	Residential ca. 1880	11523	NY 98	Freedom	Cattaraugus	Eligible		Eligible	4.1
	Residential ca. 1850	11423	NY 98	Freedom	Cattaraugus	Eligible		Eligible	4.1
00912.000151	Federal/Greek Revival house, ca. 1830; farm	9688	Blue St	Freedom	Cattaraugus	Undetermined	Previously surveyed by Panamerican	Not NRE	4.3
00912.000152	outbuildings	1379	Elton Rd	Frandom	Cattaraugus	Undetermined	Dravia valu avavavad by Danamariaan	NRE	4.2
	Greek Revival dwelling, ca. 1850/1870			Freedom	Cattaraugus		Previously surveyed by Panamerican		4.3
00912.000153	Folk Victorian house, ca. 1880	1457	Elton Rd	Freedom	Cattaraugus	Undetermined	Previously surveyed by Panamerican	Not NRE	4.3
00912.000154	Vernacular dwelling, ca. 1860	1681	Elton Rd	Freedom	Cattaraugus	Undetermined	Previously surveyed by Panamerican	Not NRE	4.3
00912.000155	Farm Complex, ca. 1890	376	Freedom Rd	Freedom	Cattaraugus	Undetermined	Previously surveyed by Panamerican	NRE	4.3
00912.000156	Siloam Cemetery		Maple Grove Rd	Freedom	Cattaraugus	Undetermined	No location point in CRIS. Previously surveyed by Panamerican.	Dup USN See 00912.000169	4.3
00912.000157	Maple Grove Cemetery		Maple Grove Rd	Freedom	Cattaraugus	Undetermined	No location point in CRIS. Previously surveyed by Panamerican.	Dup USN See 00912.000168	4.3
00912.000158	Greek Revival farmhouse, ca. 1870	10453	Maple Grove Rd	Freedom	Cattaraugus	Undetermined	Previously surveyed by Panamerican	Not NRE	4.3
	Farm Complex, ca. 1900	11016		Freedom	Cattaraugus	Undetermined	Previously surveyed by Panamerican	Undetermined	4.3
00912.000160	Camp Scout Haven (RR Station, Lakeside Lodge,	10784	NY 98	Freedom	Cattaraugus	Undetermined	Previously surveyed by Panamerican	Undetermined	4.3
00912.000167	Hutchinson Hall) Elton Cemeterv	n/a	Marble Springs Road	Elton (H)	Catteraugus	n/a	Eligible	Concur	4.2
200.2.000107		ira	(east side,) south of NY 21		Calleraugus			30001	7.2
00912.000168	Maple Grove Cemetery	n/a	Maple Grove Rd (CR	Freedom	Catteraugus	n/a	Eligible	Concur	4.2
00912.000169	Siloam Cemetery		22) at Blue St Rd Maple Grove Road,	Freedom			Eligible	Concur	4.2
00919.000005	North Lyndon School House	7617	N. of Siloam Rd North Center Rd	Lyndon	Cattaraugus	Listed		Listed (I)	4.1
	Rawson Cemetery		Rawson Rd at White	Lyndon	Catteraugus	n/a	Eligible	Concur	4.2
00920.000001	Town Hall Machias	3483	Meeting Rd. Roszyk Hill Rd	Machias (h),	Cattaraugus	Eligible	No location point in CRIS.	Eligible	4.1
00920.000001		3.30	Main Street/ CR 16	Machias (h), Machias (h),	Cattaraugus	Undetermined	No information available in CRIS. Not	No Information	4.3
		0000	Main Street	Machias	Ū		located in field	Not NRE	
00920.000003	SAK BUIIUING	9688		Machias (h), Machias	Cattaraugus	Not Eligible	Loss of integrity; vinyl siding, storefront altered. No location point in CRIS.		4.1
				Machias	Cattaraugus	Not eligible-	Building demolished.	Demolished-Not NRE	4.1
	Structure #1 (NYSDOT PIN #5576.50) Italianate	9475	South Main St			demolished			
	#5576.50) Italianate Modified Greek Revival	9475 9573	South Main St Maple St	Machias	Cattaraugus	Not Eligible	Lacks sufficient integrity to meet NRHP	Concur	4.3
00920.000010	#5576.50) Italianate				Cattaraugus Cattaraugus		criteria Lacks sufficient integrity to meet NRHP		4.3
00920.000010	#5576.50) Italianate Modified Greek Revival residence. Residence, late 19th c.	9573	Maple St	Machias Machias Machias (h),	_	Not Eligible	criteria Lacks sufficient integrity to meet NRHP criteria No additional info/ location point in CRIS.	Concur	
00920.000010 00920.000011 00920.000019	#5576.50) Italianate Modified Greek Revival residence. Residence, late 19th c. School	9573 9639	Maple St Maple St Main Street/ CR 16	Machias Machias Machias (h), Machias,	Cattaraugus Cattaraugus	Not Eligible Not Eligible Undetermined	criteria Lacks sufficient integrity to meet NRHP criteria No additional info/ location point in CRIS No school buildings were noted on NY 16.	Concur Concur Undetermined	4.3
00920.000010 00920.000011 00920.000019 00920.000042	#5576.50) Italianate Modified Greek Revival residence. Residence, late 19th c. School 3492 Roszyk Rd	9573 9639 3492	Maple St Maple St Main Street/ CR 16 Roszyk Hill Rd	Machias Machias Machias (h), Machias, Machias	Cattaraugus Cattaraugus Cattaraugus	Not Eligible Not Eligible Undetermined Not Eligible	criteria Lacks sufficient integrity to meet NRHP criteria No additional info/ location point in CRIS. No school buildings were noted on NY 16. Lacks sufficient integrity to meet NRHP criteria	Concur Concur Undetermined Concur	4.3
00920.000010 00920.000011 00920.000019 00920.000042	#5576.50) Italianate Modified Greek Revival residence. Residence, late 19th c. School 3492 Roszyk Rd 3903 Riceville Rd, Machias	9573 9639	Maple St Maple St Main Street/ CR 16	Machias Machias Machias (h), Machias,	Cattaraugus Cattaraugus	Not Eligible Not Eligible Undetermined	criteria Lacks sufficient integrity to meet NRHP criteria No additional info/ location point in CRIS. No school buildings were noted on NY 16. Lacks sufficient integrity to meet NRHP	Concur Concur Undetermined	4.3

							T	1-	
00920.000049	Union Block, 1894	9702	McKinstry Rd	Machias (h), Machias	Catteraugus	n/a	Eligible	Concur	4.2
00920.000050	Brewer Corners Cemetery	n/a	McKinstry Rd/CR 20;	Yorkshire	Catteraugus	n/a	Eligible	Concur	4.2
00020 000051	Maple Grove Cemetery	3549	SWC at Riceville Rd Roszyk Hill Rd	Machias (h),	Catteraugus	n/a	Eligible	Concur	4.2
00920.000051	Maple Grove Cerriclery	3549	Roszyk Hill Ru	Machias (II),	Calleraugus	IVa	Eligible	Concur	4.2
	Residence, ca. 1900	3795	Block Rd	Yorkshire	Cattaraugus	Not Eligible	Built in 1975.	Concur	4.3
00933.000016	Residence	10047	NY 16	Yorkshire	Cattaraugus	Not Eligible	Lacks sufficient integrity to meet NRHP criteria	Concur	4.3
00933.000019	Residential ca.1930	3108	NY 39		Cattaraugus	Eligible	спепа	Eligible	4.1
	Globe Hotel & Tavern 1822	3153	NY 39	Delevan (h),	Cattaraugus	Eligible		Eligible	4.1
22222 22224	V	,	10,000 0 :1 5 (Yorkshire		Fr. 11	N. J.	E	
00933.000021	Yorkshire Cemetery	n/a	NY 39; S. side, E.of NY 16	Yorkshire (h), Yorkshire	Cattaraugus	Eligible	No location point in CRIS.	Eligible	4.1
00933.000023	Yorkshire Corners	12089	County Line Road	Yorkshire (h),	Cattaraugus	Not Eligible	Does not meet NRHP criteria	Concur	4.3
00022 000020	Apartments Delevan/Maplehurst	n/a	Delevan-Elton Rd/CR	Yorkshire Delevan (h),	Cattorousus	n/a	Flisible	Canava	4.2
00933.000030	Cemetery	II/a	21	Yorkshire	Catteraugus	IVa	Eligible	Concur	4.2
00933.000031	McKinstry Hollow Cemetery	n/a	McKinstry Rd/CR 20; E. side, 0.1-mi S. of King Rd	Yorkshire	Catteraugus	n/a	Eligible	Concur	4.2
00945.000001	Andrews Log Mill		Regan & Mill Sts, SWCat Lime Lake OutletFishing lot	Delevan (h), Yorkshire	Cattaraugus	Undetermined.	Not NRE recommendation	Not NRE	4.3
00945.000003	Proposed Subdivision	n/a	Delevan St	Delevan (h), Yorkshire,	Cattaraugus	Undetermined	Proposed project	Not NRE	4.3
00945.000006	Residential ca.1910	14	Church St	Delevan (h), Yorkshire	Cattaraugus	Eligible		Eligible	4.1
00945.000007	Pierce Milling Co.	50	Church St	Delevan (h),	Cattaraugus	Eligible		Eligible	4.1
00945.000008	Delevan United Methodist	13	Delevan Ave	Yorkshire Delevan (h),	Cattaraugus	Eligible		Eligible	4.1
00945.000009	Church 1894 Residential ca.1880	44	Delevan Ave	Yorkshire Delevan (h),	Cattaraugus	Eligible		Eligible	4.1
00945.000010	Residential ca.1910	55	Delevan Ave	Yorkshire Delevan (h),	Cattaraugus	Eligible		Eligible	4.1
00945.000011	Multiunit-1894 (old Jackson	55	Main St	Yorkshire Delevan (h),	Cattaraugus	Eligible		Eligible	4.1
00945.000012	Hotel) Residence, Queen Anne	51	Mill St	Freedom, Delevan (h),	Catteraugus	Undetermined	Eligible	Concur	4.2
	Goo House 1884	51	Mill St	Yorkshire Delevan (h),	Cattaraugus	Eligible		Eligible	4.1
		31	NY 16, at Grove St	Yorkshire			No location point in CDIC	_	
	I.O.O.F Building ca.1910			Delevan (h), Yorkshire	Cattaraugus	Eligible	No location point in CRIS.	Eligible	4.1
00945.000014	St. Pius/Blessed Sacrament Church Complex		NY 16	Delevan (h), Yorkshire	Cattaraugus	Eligible	No location point in CRIS.	Eligible	4.1
	Residential ca.1870	95	NY 16	Delevan (h), Yorkshire	Cattaraugus	Eligible		Eligible	4.1
00945.000016	Loomis's Delevan Drive-in 1955	11771	NY 16	Delevan (h), Yorkshire	Cattaraugus	Eligible		Eligible	4.1
945.000017	Pioneer Elementary. School	30	School St	Delevan (h), Yorkshire	Cattaraugus	Eligible		Eligible	4.1
00945.000018	Residential ca.1915	35	School St	Delevan (h), Yorkshire	Cattaraugus	Eligible	No location point in CRIS.	Eligible	4.1
00948.000006	Victorian Residence with Porch and Gable Details	20	Chestnut St	Franklinville (V)	Catteraugus	Undetermined	Chestnut Hill-Maple St. HD (C)/Ind. NRE	Concur	4.2
00948.000007	Phillips Equipment	3	Church St	Franklinville (V)	Cattaraugus	Not Eligible	Does not meet NRHP criteria	Concur	4.3
00948.000008		5	Elm St	Franklinville (V)	Cattaraugus	Not Eligible	Does not meet NRHP criteria	Concur	4.3
00948.000009	Dede's Beauty Shop	7	Elm St	Franklinville (V)	Cattaraugus	Not Eligible	Does not meet NRHP criteria	Concur	4.3
	Corner Pizzeria	9	Elm St	Franklinville (V)	Cattaraugus	Not Eligible	Does not meet NRHP criteria	Concur	4.3
00948.000011	House	2-4	Elm St	Franklinville (V)	Cattaraugus	Listed	Park Square HD	Listed (D)	4.1
00948.000012	Tony's Styling Center	6	Elm St	Franklinville (V)	Cattaraugus	Listed	Park Square HD	Listed (D)	4.1
	Marting Hardware	14	Elm St	Franklinville (V)	Cattaraugus	Not Eligible	Does not meet NRHP criteria	Concur	4.3
	Pabst Residence	18	Elm St	Franklinville (V)	Cattaraugus	Note Eligible -	Demolished	Concur	4.3
00948.000017	Mercier Dental Office	2	South Main St	Franklinville (V)	Cattaraugus	Demolished Not Eligible	Lacks sufficient integrity to meet NRHP	Concur	4.3
	Chronicle Building (Gould	2	East Park Sq	Franklinville (V)	Cattaraugus	Listed	criteria Park Square HD	Listed (D)	4.1
	Building)	4.0	*		-		·		
	(Tank & Tommy)	4-6	East Park Sq	Franklinville (V)	Cattaraugus	Listed	Park Square HD	Listed (D)	4.1
	(Langs Restaurant)	8	East Park Sq	Franklinville (V)	Cattaraugus	Listed	Park Square HD	Listed (D)	4.1
00948.000024	(Hall Residence)	10	East Park Sq	Franklinville (V)	Cattaraugus	Listed	Park Square HD	Listed (D)	4.1
	Park Square		North Park Sq	Franklinville (V)	Cattaraugus	Listed	Park Square HD	Listed (D)	4.1
00948.000026	Security Trust Bank	2	North Park Sq	Franklinville (V)	Cattaraugus	Listed	Park Square HD	Listed (D)	4.1
	Farnham Building (Franklinville Agency)	1	South Park Sq	Franklinville (V)	Cattaraugus	Listed	Park Square HD	Listed (D)	4.1
	(Judy Forward Beauty Shop)	3	South Park Sq	Franklinville (V)	Cattaraugus	Listed	Park Square HD	Listed (D)	4.1
	(Dake's Restaurant) (Wallace Store)	5 7	South Park Sq	Franklinville (V)	Cattaraugus	Listed Listed	Park Square HD Park Square HD	Listed (D) Listed (D)	4.1
			South Park Sq	Franklinville (V)	Cattaraugus				4.1
	(Firehouse Liquors)	14	West Park Sq	Franklinville (V)	Cattaraugus	Listed	Park Square HD	Listed (D)	4.1
00948.000034	(Franklinville Aristocrats)	16	West Park Sq	Franklinville (V)	Cattaraugus	Listed	Park Square HD	Listed (D)	4.1
	(Next to New Shop)	18	West Park Sq	Franklinville (V)	Cattaraugus	Listed	Park Square HD	Listed (D)	4.1
	(Sprague Residence) J & L Market (former	20 22-24	West Park Sq West Park Sq	Franklinville (V) Franklinville (V)	Cattaraugus Cattaraugus	Listed Listed	Park Square HD Park Square HD	Listed (D) Listed (D)	4.1
	Masonic Hall)						*		
	Beach Commercial	26	West Park Sq	Franklinville (V)	Cattaraugus	Listed	Park Square HD	Listed (D)	4.1
	Beach Commercial	28	West Park Sq	Franklinville (V)	Cattaraugus	Listed	Park Square HD	Listed (D)	4.1
00948.000040	Larry Russell Heating & Plumbing	30	West Park Sq	Franklinville (V)	Cattaraugus	Listed	Park Square HD	Listed (D)	4.1
00948.000041	Christine's Village Fabrics	32	West Park Sq	Franklinville (V)	Cattaraugus	Listed	Park Square HD	Listed (D)	4.1
00948.000042		34	West Park Sq	Franklinville (V)	Cattaraugus	Listed	Park Square HD	Listed (D)	4.1
00948.000043	Quality Bakery	3	Pine St	Franklinville (V)	Cattaraugus	Listed	Park Square HD	Listed (D)	4.1
00948.000044	Litzenburger Barn	3	Pine St Rear	Franklinville (V)	Cattaraugus	Listed	Park Square HD	Listed (D)	4.1
	Stambro Residence	5	Pine St	Franklinville (V)	Cattaraugus	Not Eligible	Lacks sufficient integrity to meet NRHP	Concur	4.3
				Franklinville (V)	Catteraugus	Undetermined	criteria Eligible	Do Not Concur	4.2
00948.000046	Allon Docidence	7	Pine St						

00948.000048	ca. 1900 Residence	19	Green St	Franklinville (V)	Cattaraugus	Not Eligible	Lacks sufficient integrity to meet NRHP criteria	Concur	4.3
00948.000052	Franklinville Park Square			Franklinville (V)	Cattaraugus	Listed	Park Square HD	Listed (D)	4.1
00948 000054	Historic District Miner's Cabin/Simeon B.	9	Pine St	Franklinville (V)	Cattaraugus	Listed(individual)	No NRHP form in CRIS.	Listed (I)	4.1
00040.000004	Robbins (Ischua Valley		T IIIC OT	ridiidiiviic (v)	Oditaraagas	Listed(marvidual)	No Will Tolling Tollo.	Listed (I)	
00948.000055	Historical Society)	6	North Main St	Franklinville (V)	Cattaraugus	Eligible		Eligible	4.1
00948.000060		28	North Main St	Franklinville (V)	Cattaraugus	Eligible		Eligible	4.1
00948.000066	Italianate Residence	30	Elm St	Franklinville (V)	Catteraugus	n/a	Eligible	Concur	4.2
00948.000067	St. Barnabas Episcopal	n/a	NY 16 - N. Main and	Franklinville (V)	Catteraugus	n/a	Eligible	Concur	4.2
00948.000068	Church	23	Green Sts	Franklin illa () ()	Cottorousus	n/o	Flisible	Da Nat Caraus	4.0
00948.000068		23	Maple Ave Maple Ave	Franklinville (V) Franklinville (V)	Catteraugus Catteraugus	n/a n/a	Eligible Eligible	Do Not Concur Do Not Concur	4.2
	Queen Anne Residence	1	Chestnut St	Franklinville (V)	Catteraugus	n/a	Chestnut Hill-Maple St. HD (C)/Ind. NRE	Concur	4.2
00948.000072	Italianate Residence	3	Chestnut St	Franklinville (V)	Catteraugus	n/a	Chestnut Hill-Maple St. HD (C)	Concur	4.2
00948.000073	Italianate Residence	5	Chestnut St	Franklinville (V)	Catteraugus	n/a	Chestnut Hill-Maple St. HD (C)	Concur	4.2
	Craftsman Residence	7	Chestnut St	Franklinville (V)	Catteraugus	n/a	Chestnut Hill-Maple St. HD (C)	Concur	4.2
	Greek Revival Residence Late 19th century Victorian	9	Chestnut St Chestnut St	Franklinville (V) Franklinville (V)	Catteraugus Catteraugus	n/a n/a	Chestnut Hill-Maple St. HD (C) Chestnut Hill-Maple St. HD (C)	Concur	4.2
00946.000076	Residence	''	Criestriut St	Frankinville (v)	Callelaugus	IVa	Chestriat Hill-Maple St. HD (C)	Concur	4.2
00948.000077	Mixed Style Residence - Queen Anne and Colonial Revival	13	Chestnut St	Franklinville (V)	Catteraugus	n/a	Chestnut Hill-Maple St. HD (C)/Ind. NRE	Concur	4.2
00948.000078	Italianate Residence	15	Chestnut St	Franklinville (V)	Catteraugus	n/a	Chestnut Hill-Maple St. HD (C)	Concur	4.2
	Queen Anne Residence	17	Chestnut St	Franklinville (V)	Catteraugus	n/a	Chestnut Hill-Maple St. HD (C)/Ind. NRE	Concur	4.2
00948.000080	Colonial Revival Residence	19	Chestnut St	Franklinville (V)	Catteraugus	n/a	Chestnut Hill-Maple St. HD (C)	Concur	4.2
	Italianate Residence	21	Chestnut St	Franklinville (V)	Catteraugus	n/a	Chestnut Hill-Maple St. HD (C)	Concur	4.2
	Queen Anne Residence	23	Chestnut St	Franklinville (V)	Catteraugus	n/a	Chestnut Hill-Maple St. HD (C)/Ind. NRE	Concur	4.2
	Italianate Residence	6	Chestnut St	Franklinville (V)	Catteraugus	n/a	Chestnut Hill-Maple St. HD (C)	Concur	4.2
	ca. 1905 Residence Greek Residence	10 12	Chestnut St Chestnut St	Franklinville (V) Franklinville (V)	Catteraugus Catteraugus	n/a n/a	Chestnut Hill-Maple St. HD (C) Chestnut Hill-Maple St. HD (C)	Concur Concur	4.2 4.2
	Italianate Residence	12	Chestnut St	Franklinville (V)	Catteraugus	n/a n/a	Chestnut Hill-Maple St. HD (C) Chestnut Hill-Maple St. HD (C)	Concur	4.2
	16 Chestnut St Residence	16	Chestnut St	Franklinville (V)	Catteraugus	n/a	Chestnut Hill-Maple St. HD (N/C)	Concur	4.2
	Mixed Style Residence	22	Chestnut St	Franklinville (V)	Catteraugus	n/a	Chestnut Hill-Maple St. HD (C)	Concur	4.2
00948.000089	Queen Anne Residence	24	Chestnut St	Franklinville (V)	Catteraugus	n/a	Chestnut Hill-Maple St. HD (C)	Concur	4.2
	Greek Revival Residence	26	Chestnut St	Franklinville (V)	Catteraugus	n/a	Chestnut Hill-Maple St. HD (C)/Ind. NRE	Concur	4.2
00948.000091	Colonial Revival Residence	28	Chestnut St	Franklinville (V)	Catteraugus	n/a	Chestnut Hill-Maple St. HD (C)	Concur	4.2
00948.000092	Queen Anne Residence	30	Chestnut St	Franklinville (V)	Catteraugus	n/a	Chestnut Hill-Maple St. HD (C)	Concur	4.2
	Victorian Residence	32	Chestnut St	Franklinville (V)	Catteraugus	n/a	Chestnut Hill-Maple St. HD (C)	Concur	4.2
	Prairie Residence	34	Chestnut St	Franklinville (V)	Catteraugus	n/a	Chestnut Hill-Maple St. HD (C) /Ind. NRE	Concur	4.2
00948.000095	ca. 1900 Residence	36 1	Chestnut St	Franklinville (V)	Catteraugus	n/a	Chestnut Hill-Maple St. HD (C) Chestnut Hill-Maple St. HD (N/C)	Concur	4.2
	Gothic Revival Residence	3	Maple St Maple	Franklinville (V) Franklinville (V)	Catteraugus Catteraugus	n/a n/a	Chestnut Hill-Maple St. HD (N/C)	Concur	4.2
	Italianate Residence	5	Maple	Franklinville (V)	Catteraugus	n/a	Chestnut Hill-Maple St. HD (C)	Concur	4.2
	Mixed Style Residence -	7	Maple	Franklinville (V)	Catteraugus	n/a	Chestnut Hill-Maple St. HD (C)/Ind. NRE	Concur	4.2
	Greek and Italianate	_						_	
	Italianate Residence Queen Anne Residence	9	Maple Maple	Franklinville (V) Franklinville (V)	Catteraugus Catteraugus	n/a n/a	Chestnut Hill-Maple St. HD (C) Chestnut Hill-Maple St. HD (C)/Ind. NRE	Concur	4.2 4.2
	Italianate Residence	4	Maple	Franklinville (V)	Catteraugus	n/a	Chestnut Hill-Maple St. HD (C)	Concur Concur	4.2
	Queen Anne Residence	6	Maple	Franklinville (V)	Catteraugus	n/a	Chestnut Hill-Maple St. HD (C)	Concur	4.2
	Italianate/ Greek Rev.	10	Maple	Franklinville (V)	Catteraugus	n/a	Chestnut Hill-Maple St. HD (C)	Concur	4.2
00040 000405	Residence		Cometon / Hill Dd	Franklinville (V)	Cattorousus	2/2	Fliaible	Company	4.0
	Mount Prospect Cemetery Sardinia Historical Museum	12070	Cemetery Hill Rd Savage Rd	Sardinia (h),	Catteraugus	n/a Listed	Eligible	Concur Listed (I)	4.2
02022.000001	(Old Sardinia Town Hall/ Former Baptist Church)	12010	ouruge na	Sardinia		Liotod		Liotod (t)	7.1
02922.000002	Odd Fellows Hall	11410	NY 16; NWC at	Chaffee (h),	Erie	Not Eligible	Lacks sufficient integrity to meet NRHP	Concur	4.3
02922.000003	Residence, Greek Revival	12865	AllenRd Allen Rd	Sardinia Chaffee (h),	Erie	Not Eligible	Lacks sufficient integrity to meet NRHP	Concur	4.3
02922.000004	Residence, Greek Revival	11720	NY 16/Olean Rd	Sardinia Chaffee (h),		Eligible	criteria Identified at 19 Allen Rd in CRIS Property identified at #11870 NY 16 in	Eligible	4.1
				Sardinia		3	CRIS. No such address in County GIS	3	
02922.000005	Residence, ca. 1880s, 1.5	11600	NY 16/ Olean Rd,	Chaffee (h),	Erie	Not Eligible	parcel data. Lacks sufficient integrity to meet NRHP	Concur	4.3
02922.000007	story frame Goodemote Residence,		W.side Savage Rd; E.side, N.	Sardinia Sardinia (h),		Eligible	criteria No location point in CRIS.	Eligible	4.1
02922.000008	Italianate La Scala Residence,		of West Rd Genesee Rd; S.Side,	Sardinia Sardinia		Eligible	No location point in CRIS.	Eligible	4.1
	Italianate		E. of SavageRd						
	Sardinia Community Center	12320	Savage Rd	Sardinia (h), Sardinia		Eligible		Eligible	4.1
	Commercial / Dwelling Store Front	12849	West Schutt Rd,west of NY 39	Sardinia		Eligible	No location point in CRIS.	Eligible	4.1
02922.000020		160	Savage Rd	Sardinia, Erie	Erie	Undetermined	Not located. No location point in CRIS. No such address in Erie County GIS	No Information	4.3
			NY 16	Sardinia		Eligible		Eligible	4.1
	Residential	11720							4.1
	Rider-Hopkins Farm	11720	Benton Rd	Sardinia		Listed		Listed (I)	
02922.000028 02922.000029	Rider-Hopkins Farm Complex Residential ca.1840	12820 12019	Benton Rd NY 16	Sardinia Sardinia		Eligible		Eligible	4.1
02922.000028 02922.000029	Rider-Hopkins Farm Complex Residential ca.1840 Earl's Drive-in Restaurant	12820	Benton Rd	Sardinia			Earl's closed in 2012		4.1 4.1
02922.000028 02922.000029 02922.000030	Rider-Hopkins Farm Complex Residential ca.1840 Earl's Drive-in Restaurant 1956	12820 12019	NY 16 Olean Rd	Sardinia Sardinia Sardinia		Eligible Eligible		Eligible Eligible	4.1
02922.000028 02922.000029 02922.000030 02922.000032	Rider-Hopkins Farm Complex Residential ca.1840 Earl's Drive-in Restaurant	12820 12019	Benton Rd NY 16	Sardinia Sardinia		Eligible	Earl's closed in 2012 No location point in CRIS.	Eligible	
02922.000028 02922.000029 02922.000030 02922.000032 02922.000033	Rider-Hopkins Farm Complex Residential ca. 1840 Earl's Drive-in Restaurant 1956 Sardinia Cemetery	12820 12019 12139	Benton Rd NY 16 Olean Rd Genesee Rd; S.side, Genesee Rd NY 39; SW ofMiddle	Sardinia Sardinia Sardinia Sardinia		Eligible Eligible Eligible		Eligible Eligible Eligible	4.1
02922.000028 02922.000029 02922.000030 02922.000032 02922.000033 02922.000034	Rider-Hopkins Farm Complex Residential ca.1840 Earl's Drive-in Restaurant 1956 Sardinia Cemetery Residential 1850	12820 12019 12139 12839	Benton Rd NY 16 Olean Rd Genesee Rd; S.side, Genesee Rd NY 39; SW ofMiddle Rd	Sardinia Sardinia Sardinia Sardinia Sardinia Sardinia Sardinia		Eligible Eligible Eligible Eligible Eligible	No location point in CRIS.	Eligible Eligible Eligible Eligible Eligible Eligible	4.1 4.1 4.1 4.1
02922.000028 02922.000029 02922.000030 02922.000032 02922.000033 02922.000034	Rider-Hopkins Farm Complex Residential ca.1840 Earl's Drive-in Restaurant 1956 Sardinia Cemetery Residential 1850 Smith Cemetery Residential ca.1880	12820 12019 12139 12839 12839	Benton Rd NY 16 Olean Rd Genesee Rd; S.side, Genesee Rd NY 39; SW ofMiddle Rd Savage Rd	Sardinia Sardinia Sardinia Sardinia Sardinia Sardinia Sardinia Sardinia Sardinia		Eligible Eligible Eligible Eligible Eligible Eligible Eligible	No location point in CRIS.	Eligible Eligible Eligible Eligible Eligible Eligible	4.1 4.1 4.1 4.1 4.1
02922.000028 02922.000039 02922.000030 02922.000033 02922.000034 02922.000036	Rider-Hopkins Farm Complex Residential a.a. 1840 Earl's Drive-in Restaurant 1956 Sardinia Cemetery Residential 1850 Smith Cemetery Residential ca. 1880 Residential ca. 1860	12839 12340 12110	Benton Rd NY 16 Olean Rd Genesee Rd; S.side, Genesee Rd NY 39; SW ofMiddle Rd Savage Rd Savage Rd	Sardinia Sardinia Sardinia Sardinia Sardinia Sardinia Sardinia Sardinia Sardinia (h), Sardinia Sardinia (h), Sardinia		Eligible Eligible Eligible Eligible Eligible Eligible Eligible Eligible	No location point in CRIS.	Eligible Eligible Eligible Eligible Eligible Eligible Eligible	4.1 4.1 4.1 4.1 4.1
02922.000028 02922.000029 02922.000030 02922.000033 02922.000034 02922.000035 02922.000036	Rider-Hopkins Farm Complex Residential a.a. 1840 Earl's Drive-in Restaurant 1956 Sardinia Cemetery Residential 1850 Smith Cemetery Residential ca. 1880 Residential ca. 1860	12820 12019 12139 12839 12839	Benton Rd NY 16 Olean Rd Genesee Rd; S.side, Genesee Rd NY 39; SW ofMiddle Rd Savage Rd	Sardinia (h), Sardinia (h),		Eligible Eligible Eligible Eligible Eligible Eligible Eligible	No location point in CRIS.	Eligible Eligible Eligible Eligible Eligible Eligible	4.1 4.1 4.1 4.1 4.1

02922.000039	Residential ca.1840	12830	W. Schutt Rd	Sardinia (h),		Eligible		Eligible	4.1
02922.000040	Bigelow General Store 1852	12830	W. Schutt Rd; NEC at	Sardinia Sardinia (h),		Eligible		Eligible	4.1
002922.000045		134	Savage Rd Allen Rd (CR 224)	Sardinia Chaffee, Sardinia		n/a	Eligible	Do Not Concur	4.2
12101.000001	O'Neil House, Greek Revival, ca. 1850	6374	Youngers Rd	Arcade	Wyoming	Not Eligible - Demolished	Demolished	Concur	4.3
12101.000002	Downs House, Greek Revival, 5-bay side- gabled	n/a	Java Lake Rd/Buck St;W. Side, 1.25-mi N. ofCattaraugus Creek	Arcade	Wyoming	Undetermined	No street address/ location point in CRIS	NRE	4.3
12101.000003	Jackson House	6208	Java Lake Rd/Buck St;E. Side, 1.25-mi N. ofCattaraugus Creek	Arcade	Wyoming	Undetermined	No street address/ location point in CRIS	No Information	4.3
12101.000007	Curriers Rd School, one- room schoolhouse (Dist #3), ca. 1843		Currier Rd; W. side, S.of Gear Rd	Arcade	Wyoming	Not Eligible - Demolished	Demolished	Concur	4.3
12101.000011	Sherman Homestead, Italianate	303	NY 39	Arcade	Wyoming	Not Eligible	Lacks sufficient integrity to meet NRHP criteria	Concur	4.3
12101.000016	Joseph Szumigala Farm of 255 Acres	6832	Northwoods Rd	Arcade	Wyoming	Not Eligible	Lacks sufficient integrity to meet NRHP criteria	Concur	4.3
	Arcade & Attica Railroad		Genesee Rd	Arcade	Wyoming	Listed	Attica & Arcade Railroad HD	Listed (D)	4.1
	Residential 1906 Pioneer Christian Fellowship	7783 303	County Line Rd Main St	Arcade Arcade	Wyoming Wyoming	Eligible Eligible		Eligible Eligible	4.1 4.1
	Complex St. Mary's Cemetery &	n/a	East Arcade Rd	Arcade	Wyoming	Eligible		Eligible	4.1
	Parish	2473				-			
	Farm Complex Farm Complex (Abandon)	24/3 n/a	Bray Rd Genesee Rd	Arcade Arcade	Wyoming Wyoming	Eligible Eligible	No additional information in CRIS.	Eligible Eligible	4.1 4.1
	Hiram Lake Club	13	Hiram Lake Rd	Hiram Lake,	Wyoming	Eligible		Eligible	4.1
12101.000037	Residential, ca. 1850	6208	Java Lake Rd	Arcade Arcade	Wyoming	Undetermined	Previously surveyed by Panamerican	Dup USN See	4.3
12106.000003	B&O Railroad Stone Bridge	n/a	Wing St [i.e.	Eagle	Wyoming	Undetermined	Previously surveyed by Panamerican	12101.000003 Undetermined	4.3
12106.000004	First Wesleyan Methodist Church of Cadwells Corner, ca. 1882	n/a	RobinsonRoad] Washburn Rd; NEC atCadwell Rd	Cadwells Corners (h), Eagle	Wyoming	Undetermined	Previously surveyed by Panamerican	Not NRE	4.3
12106.000005	B&O Railroad Wooden Arch	n/a	Horton Rd; N.	Eagle	Wyoming	Undetermined	Not located	No Information	4.3
12106.000006	Bridge Eagle Village Methodist	n/a	ofHillside Rd Eagle Rd, W. side,	Eagle	Wyoming	Undetermined	No street address/ location point in CRIS	Could not Locate	4.3
12106.000007	Church Eagle District School 10, ca.	n/a	3bldgs N. of NY 39 Eagle Rd, W. side,	Eagle	Wyoming	Undetermined	No street address/location point in CRIS.	Could not Locate	4.3
12106.000008	Bliss Hotel	3396	4bldgs N. of NY 39 School St	Bliss (h), Eagle	Wyoming	Not Eligible	Lacks sufficient integrity to meet NRHP	Concur	4.3
12106.000009	Bliss High School, ca. 1920	n/a	East Main St; N.	Bliss (h),Eagle	Wyoming	Not Eligible	Lacks sufficient integrity to meet NRHP	Concur	4.3
12106.000010	Sund Residence, Greek	6251	side,E. of Rte 362 Flynn Rd	Eagle	Wyoming	Not Eligible	Lacks sufficient integrity to meet NRHP	Concur	4.3
12106.000011	Revival Eagle Valley Lodge, ca. 1880	3415	Liberty St	Bliss (h),Eagle	Wyoming	Eligible	criteria	Eligible	4.1
12106.000016	Bliss Block, ca. 1920	3399	Main St	Bliss (h),Eagle	Wyoming	Undetermined	Previously surveyed by Panamerican.	Not NRE	4.3
12106.000017	Bliss Baptist Church, ca. 1920	3402	Main St	Bliss (h),Eagle	Wyoming	Undetermined	Previously surveyed by Panamerican.	Not NRE	4.3
12106.000018	Reynolds House, Craftsman bungalow, ca. 1920	3405	Main St	Eagle	Wyoming	Undetermined	Previously surveyed by Panamerican.	NRE	4.3
12106.000019	Deck Girder Bridge, ca. 1880/1914		NY 362	Eagle	Wyoming	Undetermined	Previously surveyed by Panamerican.	Undetermined	4.3
12106.000020	Possible Bliss RR Station, ca. 1880	6586	NY 362	Eagle	Wyoming	Undetermined	Previously surveyed by Panamerican.	Undetermined	4.3
12106.000021	Eagle Cemetery, ca. 1830		Genesee Rd; S. Side,E. of Eagle Rd	Eagle	Wyoming	Undetermined	No location point in CRIS. Previously surveyed by Panamerican.	NRE	4.3
12113.000006	Gen. Dole House, Federal, ca. 1830		East Koy Rd; NWC atNewcomb Rd	Pike (T))	Wyoming	Undetermined	Previously surveyed by Panamerican.	NRE	4.3
	Hulette Building	10-12	Liberty St	Arcade (V)	Wyoming	Eligible		Eligible	4.1
	Barnes House Attica & Arcade RR Station	328 278	West Main St Main St	Arcade (V) Arcade (V)	Wyoming Wyoming	Eligible Listed	Attica & Arcade Railroad HD	Eligible Listed (D)	4.1 4.1
	Newman Gileta Res	332	West Main St	Arcade (V)	Wyoming	Eligible	, and a rioude rambau HD	Eligible	4.1
12143.000005	George Hogue House	358	West Main St	Arcade (V)	Wyoming	Eligible		Eligible	4.1
	McNair House	364	West Main St	Arcade (V)	Wyoming	Eligible		Eligible	4.1
12143.000007		372	West Main St	Arcade (V)	Wyoming	Eligible		Eligible	4.1
12143.000008 12143.000009	Arcade Fire Hall 1939	15 62	Liberty St Mill St	Arcade (V) Arcade (V)	Wyoming	Eligible Eligible		Eligible	4.1 4.1
	Col Woodruft House	124	Park St	Arcade (V) Arcade (V)	Wyoming Wyoming	Eligible	+	Eligible Eligible	4.1
		245	North St	Arcade (V)	Wyoming	Eligible	 	Eligible	4.
	Shepard McAdoo	385	West Main St	Arcade (V)	Wyoming	Eligible	<u> </u>	Eligible	4.1
			Liberty St	Arcade (V)	Wyoming	Eligible		Eligible	4.1
12143.000013	Foote Kieffer Residence	184	Liberty St				†		4.1
12143.000013 12143.000014 12143.000015	Foote Kieffer Residence Shedd	184 17	Haskell Ave	Arcade (V)	Wyoming	Eligible		Eligible	
12143.000013 12143.000014 12143.000015 12143.000016	Foote Kieffer Residence Shedd First Baptist Church	17	Haskell Ave Main St	Arcade (V) Arcade (V)	Wyoming	Eligible	No location point in CRIS.	Eligible	4.1
12143.000014 12143.000015 12143.000016 12143.000017	Foote Kieffer Residence Shedd First Baptist Church Wilson Building	17 249	Haskell Ave Main St Main St	Arcade (V) Arcade (V) Arcade (V)	Wyoming Wyoming	Eligible Eligible	No location point in CRIS.	Eligible Eligible	4.1 4.1
12143.000013 12143.000014 12143.000015 12143.000016 12143.000017 12143.000019	Foote Kieffer Residence Shedd First Baptist Church Wilson Building Rosier Hardware	17 249 285	Haskell Ave Main St Main St Main St	Arcade (V) Arcade (V) Arcade (V) Arcade (V)	Wyoming Wyoming Wyoming	Eligible Eligible Eligible	No location point in CRIS.	Eligible Eligible Eligible	4.1 4.1 4.1
12143.000013 12143.000014 12143.000015 12143.000016 12143.000017 12143.000019 12143.000020	Foote Kieffer Residence Shedd First Baptist Church Wilson Building Rosier Hardware Stearns Peggs Residence	249 285 409	Haskell Ave Main St Main St Main St Wain St West Main St	Arcade (V) Arcade (V) Arcade (V) Arcade (V) Arcade (V) Arcade (V)	Wyoming Wyoming Wyoming Wyoming	Eligible Eligible Eligible Eligible	No location point in CRIS.	Eligible Eligible Eligible Eligible	4.1 4.1 4.1 4.1
12143.00013 12143.00014 12143.00015 12143.00016 12143.00017 12143.00019 12143.00020 12143.00020	Foote Kieffer Residence Shedd First Baptist Church Wilson Building Rosier Hardware Stearns Peggs Residence Sanford Ronam	249 285 409 451	Haskell Ave Main St Main St Main St West Main St West Main St West Main St	Arcade (V)	Wyoming Wyoming Wyoming Wyoming Wyoming	Eligible Eligible Eligible Eligible Eligible Eligible	No location point in CRIS.	Eligible Eligible Eligible Eligible Eligible	4.1 4.1 4.1 4.1
12143.000013 12143.000014 12143.000015 12143.000016 12143.000010 12143.000019 12143.000020 12143.000021 12143.000021	Foote Kieffer Residence Shedd First Baptist Church Wilson Building Rosier Hardware Steams Peggs Residence Sanford Ronam Pangel Residence	249 285 409 451 401-403	Haskell Ave Main St Main St Main St West Main St West Main St West Main St West Main St	Arcade (V)	Wyoming Wyoming Wyoming Wyoming Wyoming Wyoming Wyoming	Eligible Eligible Eligible Eligible Eligible Eligible Eligible	No location point in CRIS.	Eligible Eligible Eligible Eligible Eligible Eligible	4.1 4.1 4.1 4.1 4.1
12143.000013 12143.000014 12143.000015 12143.000016 12143.000017 12143.000019 12143.000020 12143.000021 12143.000022 12143.000023	Foote Kieffer Residence Shedd First Baptist Church Wilson Building Rosier Hardware Steams Peggs Residence Sanford Ronam Pangel Residence Barnes House- ca. 1875	249 285 409 451 401-403 395	Haskell Ave Main St Main St Main St West Main St	Arcade (V)	Wyoming Wyoming Wyoming Wyoming Wyoming Wyoming Wyoming Wyoming Wyoming	Eligible Eligible Eligible Eligible Eligible Eligible Eligible Eligible	No location point in CRIS.	Eligible Eligible Eligible Eligible Eligible Eligible Eligible Eligible	4.1 4.1 4.1 4.1 4.1 4.1
12143.000013 12143.000014 12143.000016 12143.000016 12143.000017 12143.000019 12143.000020 12143.000022 12143.000022 12143.000023 12143.000023	Foote Kieffer Residence Shedd First Baptist Church Wilson Building Rosier Hardware Stearns Peggs Residence Sanford Ronam Pangel Residence Barnes House- ca.1875 Gibby House	249 285 409 451 401-403 395 331	Haskell Ave Main St Main St Main St West Main St	Arcade (V)	Wyoming	Eligible Eligible Eligible Eligible Eligible Eligible Eligible Eligible Eligible	No location point in CRIS.	Eligible Eligible Eligible Eligible Eligible Eligible Eligible Eligible Eligible	4.1 4.1 4.1 4.1 4.1 4.1 4.1
12143.000013 12143.000014 12143.000015 12143.000016 12143.000019 12143.000029 12143.000021 12143.000021 12143.000023 12143.000024 12143.000024 12143.000024	Foote Kieffer Residence Shedd First Baptist Church Wilson Building Rosier Hardware Stearns Peggs Residence Sanford Ronam Pangel Residence Barnes House- ca.1875 Gibby House Striken House	249 285 409 451 401-403 395	Haskell Ave Main St Main St Main St West Main St	Arcade (V)	Wyoming	Eligible Eligible Eligible Eligible Eligible Eligible Eligible Eligible	No location point in CRIS.	Eligible Eligible Eligible Eligible Eligible Eligible Eligible Eligible	4.1 4.1 4.1 4.1 4.1 4.1
12143.000013 12143.000014 12143.000015 12143.000016 12143.000019 12143.000029 12143.000021 12143.000021 12143.000023 12143.000024 12143.000024 12143.000024	Foote Kieffer Residence Shedd First Baptist Church Wilson Building Rosier Hardware Steams Peggs Residence Sanford Ronam Pangel Residence Barnes House- ca.1875 Gibby House Striken House Strong 1857	249 285 409 451 401-403 395 331 351	Haskell Ave Main St Main St Main St Main St West Main St	Arcade (V)	Wyoming	Eligible	No location point in CRIS.	Eligible	4.1 4.1 4.1 4.1 4.1 4.1 4.1 4.1
12143.000013 12143.000014 12143.000016 12143.000016 12143.000017 12143.000020 12143.000021 12143.000022 12143.000023 12143.000024 12143.000024 12143.000024 12143.000024	Foote Kieffer Residence Shedd First Baptist Church Wilson Building Rosier Hardware Steams Peggs Residence Sanford Ronam Pangel Residence Barnes House- ca.1875 Gibby House Striken House Strong 1857	17 249 285 409 451 401-403 395 331 351 173	Haskell Ave Main St Main St Main St West Main St East Main St	Arcade (V)	Wyoming	Eligible	No location point in CRIS.	Eligible	4.1 4.1 4.1 4.1 4.1 4.1 4.1 4.1
12143.000013 12143.000014 12143.000016 12143.000016 12143.000017 12143.000021 12143.000022 12143.000023 12143.000023 12143.000024 12143.000024 12143.000024 12143.000025 12143.000028	Foote Kieffer Residence Shedd First Baptist Church Wilson Building Rosier Hardware Steams Peggs Residence Sanford Ronam Pangel Residence Barnes House- ca.1875 Gibby House Striken House Striven House Strong 1857 The Railroad Store Sinats Peter & Paul RC Church Cirrito Residence cq.1880	17 249 285 409 451 401-403 395 331 351 173 281 417	Haskell Ave Main St Main St Main St West Main St	Arcade (V)	Wyoming	Eligible	No location point in CRIS.	Eligible	4.1 4.1 4.1 4.1 4.1 4.1 4.1 4.1 4.1 4.1
12143.000013 12143.000014 12143.000016 12143.000016 12143.000017 12143.000020 12143.000021 12143.000022 12143.000022 12143.000022 12143.000025 12143.000025 12143.000026 12143.000026 12143.000026 12143.000028	Foote Kieffer Residence Shedd First Baptist Church Wilson Building Rosier Hardware Steams Peggs Residence Sanford Ronam Pangel Residence Barnes House- ca.1875 Gibby House Striken House Strong 1857 The Railroad Store Sinats Peter & Paul RC Church	17 249 285 409 451 401-403 395 331 351 173 281 417	Haskell Ave Main St Main St Main St West Main St East Main St West Main St West Main St East Main St West Main St	Arcade (V)	Wyoming	Eligible	No location point in CRIS.	Eligible	4.1 4.1 4.1 4.1 4.1 4.1 4.1 4.1 4.1

12143.000033	Bently Romance Residence	43	Park St	Arcade (V)	Wyoming	Eligible		Eligible	4.1
121/13 00003/	Buffalo & Susquehanna RR	99-101	Park St	Arcade (V)	Wyoming	Eligible		Eligible	4.1
12143.000034	Depot	99-101	raik St	Alcade (V)	vvyoning	Eligible		Liigibie	4.1
12143.000035	Frank St. John House	44	Pearl St	Arcade (V)	Wyoming	Eligible		Eligible	4.1
	Beebe House 1890	190	East Main St	Arcade (V)	Wyoming	Eligible		Eligible	4.1
	Mason Howlet House	138	East Main St	Arcade (V)	Wyoming	Eligible		Eligible	4.1
	Masonic Temple	000 000	Main St	Arcade (V)	Wyoming	Eligible	No location point in CRIS.	Eligible	4.1
12143.000039	(Tri-County Publication) Beardsley Building	286-290 250-254	Main St Main St	Arcade (V) Arcade (V)	Wyoming Wyoming	Eligible Eligible		Eligible Eligible	4.1
12143.000040	Arcade Hotel	250-254	Main St	Arcade (V)	Wyoming	Eligible		Eligible	4.1
	Richardson Homestead	101	North St	Arcade (V)	Wyoming	Eligible		Eligible	4.1
	Parker Homestead	99	North St	Arcade (V)	Wyoming	Eligible		Eligible	4.1
12143.000045	Lyon Homestead	111	East Main St	Arcade (V)	Wyoming	Eligible		Eligible	4.1
12143.000046		135	East Main St	Arcade (V)	Wyoming	Eligible		Eligible	4.1
	Gibson House	146	East Main St	Arcade (V)	Wyoming	Eligible		Eligible	4.1
	Parker House	161 169	East Main St	Arcade (V)	Wyoming	Eligible		Eligible	4.1
	Old Baptist Parsonage Beardsley Keeney Hayes	253-259	East Main St Main St	Arcade (V) Arcade (V)	Wyoming Wyoming	Eligible Eligible		Eligible Eligible	4.1 4.1
12143.000030	Building (Western Auto	200-200	Walliot	Alcade (V)	wyoning	Liigibie		Liigible	7.1
	Colthills Schnirders)								
	Steele Foote Building	261	Main St	Arcade (V)	Wyoming	Eligible		Eligible	4.1
	Richardson Block	241-247	Main St	Arcade (V)	Wyoming	Eligible		Eligible	4.1
12143.000053	(Collins Residence)	217 16	East Main St Rule Dr	Arcade (V) Arcade (V)	Wyoming Wyoming	Eligible Eligible		Eligible Eligible	4.1
	Wilson House (Arcade Free	365	West Main Street	Arcade (V)	Wyoming	Eligible		Eligible	4.1
12140.000000	Library)	000	West Main outet	/ licade (v)	wyoning	Liigibic		Liigibic	7.1
12143.000061	Arcade Elementary School	315	West Main Street	Arcade (V)	Wyoming	Eligible		Eligible	4.1
12143.000064		415	Main St	Arcade (V)	Wyoming	Eligible		Eligible	4.1
12143.000066	Residential, Queen Anne-	76	Liberty St	Arcade (V)	Wyoming	Not Eligible	Lacks sufficient integrity to meet NRHP	Concur	4.3
12143.000067	modified Residential 1928	36	Allen St	Arcade (V)	Wyoming	Eligible	criteria	Eligible	4.1
	Residential 1928	38	Allen St	Arcade (V) Arcade (V)	Wyoming	Eligible	1	Eligible	4.1
	Residential 1915	48	Allen St	Arcade (V)	Wyoming	Eligible	<u> </u>	Eligible	4.1
12143.000070	Borden Cheese Factory	58	Church St	Arcade (V)	Wyoming	Eligible		Eligible	4.1
12143.000071	Residential ca.1840	111	East Main St	Arcade (V)	Wyoming	Eligible		Eligible	4.1
	Residential ca.1870	128	East Main St	Arcade (V)	Wyoming	Eligible		Eligible	4.1
	Residential ca.1860	129	East Main St	Arcade (V)	Wyoming	Eligible	1	Eligible	4.1
	Residential ca.1900	143	East Main St	Arcade (V)	Wyoming Wyoming	Eligible		Eligible	4.1 4.1
	Residential ca.1900 Residential ca.1857	154 173	East Main St East Main St	Arcade (V) Arcade (V)	Wyoming	Eligible Eligible		Eligible Eligible	4.1
	Residential 1910	73	Liberty St	Arcade (V)	Wyoming	Eligible		Eligible	4.1
	Residential 1910	97	Liberty St	Arcade (V)	Wyoming	Eligible		Eligible	4.1
12143.000079	Residential 1870/1925	184	Liberty St	Arcade (V)	Wyoming	Eligible		Eligible	4.1
	Residential ca.1900	199	Liberty St	Arcade (V)	Wyoming	Eligible		Eligible	4.1
12143.000081	S.S. Peter & Paul RC	417	Main St	Arcade (V)	Wyoming	Eligible		Eligible	4.1
12143.000082	Cemetery Arcade Lumber ca.1930	430	Main St	Arcade (V)	Wyoming	Eligible		Eligible	4.1
	Residential ca.1900	23	Maple St	Arcade (V)	Wyoming	Eligible		Eligible	4.1
12143.000084		26	Maple St	Arcade (V)	Wyoming	Eligible		Eligible	4.1
12143.000085	Residential ca.1890	245	North St	Arcade (V)	Wyoming	Eligible		Eligible	4.1
12143.000087	Residential ca.1910	29	Park St	Arcade (V)	Wyoming	Eligible		Eligible	4.1
	Residential ca.1860/1915	43	Park St	Arcade (V)	Wyoming	Eligible		Eligible	4.1
	Residential ca.1845	44	Park St	Arcade (V)	Wyoming	Eligible		Eligible	4.1
12143.000090	Residential ca.1890 Residential ca.1911	82 93	Park St Park St	Arcade (V) Arcade (V)	Wyoming Wyoming	Eligible Eligible		Eligible Eligible	4.1
12143.000091	Arcade Rural Cemetery	93	Park St	Arcade (V)	Wyoming	Eligible		Eligible	4.1
	Hummingbird Toy Co. 1918		Sanford St	Arcade (V)	Wyoming	Eligible		Eligible	4.1
	g,				,9	9			
12143.000094	Residential 1871/1905	506	West Main St	Arcade (V)	Wyoming	Eligible		Eligible	4.1
12143.000095		697	West Main St	Arcade (V)	Wyoming	Eligible		Eligible	4.1
12142 000006	Company Water Tower	120	Water St	Arondo (V)	Myomina	Eligible		Eligible	11
	Residential ca.1920 Phonehouse ca.1930	129 14	Liberty St	Arcade (V) Arcade (V)	Wyoming Wyoming	Eligible Eligible	1	Eligible Eligible	4.1
	Arcade Methodist Church	212	Main St	Arcade (V)	Wyoming	Eligible	1	Eligible	4.1
	ca.1840, 1878, 1925					-		_	
	Residential ca.1910	216	Main St	Arcade (V)	Wyoming	Eligible		Eligible	4.1
	Residential ca.1840	216	Main St	Arcade (V)	Wyoming	Eligible		Eligible	4.1
	Commercial ca.1915 Commercial ca.1900	239-235 247-241	Main St	Arcade (V)	Wyoming	Eligible		Eligible	4.1
	Commercial ca.1900 Commercial ca.1890	250-254	Main St Main St	Arcade (V) Arcade (V)	Wyoming Wyoming	Eligible Eligible	1	Eligible Eligible	4.1
	Commercial ca. 1900	259-253	Main St	Arcade (V)	Wyoming	Eligible	1	Eligible	4.1
	Commercial ca.1899	261	Main St	Arcade (V)	Wyoming	Eligible		Eligible	4.1
12143.000113	Arcade Hotel ca.1860	266	Main St	Arcade (V)	Wyoming	Eligible		Eligible	4.1
	Commercial 1878/1940	270-272	Main St	Arcade (V)	Wyoming	Eligible		Eligible	4.1
	Commercial ca. 1921	279/277	Main St	Arcade (V)	Wyoming	Eligible		Eligible	4.1
	Commercial 1872 Commercial ca.1920	286-290 293-295	Main St Main St	Arcade (V) Arcade (V)	Wyoming Wyoming	Eligible Eligible		Eligible Eligible	4.1
	Residential ca.1920	293-295 302	Main St Main St	Arcade (V) Arcade (V)	Wyoming	Eligible	1	Eligible	4.1
	Residential ca. 1900	304	Main St	Arcade (V)	Wyoming	Eligible	1	Eligible	4.1
	Residential ca. 1890	332	Main St	Arcade (V)	Wyoming	Eligible		Eligible	4.1
12143.000132	Residential ca. 1890	339	Main St	Arcade (V)	Wyoming	Eligible		Eligible	4.1
	Residential ca. 1890	334	Main St	Arcade (V)	Wyoming	Eligible		Eligible	4.1
	Residential ca.1900	357	Main St	Arcade (V)	Wyoming	Eligible		Eligible	4.1
	Residential ca.1875	395	Main St	Arcade (V)	Wyoming	Eligible		Eligible	4.1
12143.000138	Residential Residential ca.1900	5 205	Water St Main St	Arcade (V) Arcade (V)	Wyoming Wyoming	Eligible Eligible	+	Eligible Eligible	4.1
	Residential ca. 1900	205	Main St	Arcade (V) Arcade (V)	Wyoming	Eligible	1	Eligible	4.1
	Residential ca. 1850	213	Main St	Arcade (V)	Wyoming	Eligible	1	Eligible	4.1
12143.000142	West St Bridge /	=:0	West St	Arcade (V)	Wyoming	Eligible		Eligible	4.1
	BIN3319440 NRE					3			1
40440.0001	perNYSDOT Inventory		Main Ct	An	106	E0-0-2		Flisib'-	+
12143.000144	F. & A.M. = Arcade Masonic Lodge 419	296	Main St	Arcade (V)	Wyoming	Eligible		Eligible	4.1
12143.000147		44	Maple St	Arcade (V)	Wyoming	Eligible	1	Eligible	4.1
	Arcade Manor	100	Sherman Drive	Arcade (V)	Wyoming	Eligible		Eligible	4.1
							<u> </u>		<u> </u>

10110 000001	2 11		144 (144) 04	B:: 4.0		Fr	lar constant	les au	
	Capron House	74	West Main St	Pike (V)	Wyoming	Eligible	Not in Viewshed	Eligible	4.1
12146.000002		59	East Main St	Pike (V)	Wyoming	Eligible	No AIDLID forms in ODIO	Eligible	4.1
	Pike Baptist Church, 1881	72	West Main St	Pike (V)	Wyoming	Listed	No NRHP form in CRIS.	Listed (I)	4.1
	Anson Hinman House Newcomb Buggy Factory	44 65	East Main St. Main St	Pike (V) Pike (V)	Wyoming Wyoming	Eligible Eligible		Eligible Eligible	4.1 4.1
12146.000006	(Pike Library) Lathrop Block, commercial 2- story w/ false front, ca. 1835	n/a	Main St; SWC at Union	Pike (V)	Wyoming	Not Eligible	Fair-poor condition. False fronts removed. Lacks sufficient integrity to meet NRHP	Concur	4.3
12146.000007	Ballinger Tavern House (Fies		Main St; opp. E.Koy	Pike (V)	Wyoming	Eligible	criteria No location point in CRIS.	Eligible	4.1
12146.000008	Residence Adams House(Beardsley	36	Rd East Main St	Pike (V)	Wyoming	Eligible		Eligible	4.1
12146.000009	Residence) Mill House (Wyoming Co.		Main St	Pike (V)	Wyoming	Eligible	No location point in CRIS.	Eligible	4.1
12146.000010	Fair Museum) Bowen House (Morgan	53	North Water St	Pike (V)	Wyoming	Eligible		Eligible	4.1
12146.000011	Residence) Prentice House (Twiss	54	North Water St	Pike (V)	Wyoming	Eligible		Eligible	4.1
12146.000012	Residence) Green HS (Olivera Livera	64	North Water St	Pike (V)	Wyoming	Eligible		Eligible	4.1
12146.000013	House) Green HS (Henry residence)	56	North Water St	Pike (V)	Wyoming	Eligible		Eligible	4.1
12146.000015	Sherill House (Flint Garage),		Darby Ln; s. side; W.of	Pike (V)	Wyoming	Undetermined	No street address/location point in CRIS.	Could not Locate	4.3
12146.000017	Greek Revival Residence	1	Main St Church St.	Pike (V)	Wyoming	Not Eligible	Lacks sufficient integrity to meet NRHP	Concur	4.3
12146.000018	Fairground Barn		Church St.	Pike (V)	Wyoming	Undetermined	Photo in CRIS shows a house and mobile	Undermined	4.3
12146.000026	Residence, eclectic late 19th	39	East Main St	Pike (V)	Wyoming	Undetermined	home. Previously surveyed by Panamerican.	Undetermined	4.3
12146.000031	Residence, Greek Revival w/wraparound porch	49	East Main St	Pike (V)	Wyoming	Undetermined		Undetermined	4.3
12146.000039	Commercial, 1-story (Pike Town Hall)	60	East Main St	Pike (V)	Wyoming	Undetermined	No location point in CRIS. Previously surveyed by Panamerican.	Undetermined	4.3
12146.000041	Building	62	East Main St	Pike (V)	Wyoming	Undetermined		Dup. USN 12146.000075 Not NRE	4.3
12146.000048	Buildina	51	North Water St	Pike (V)	Wyoming	Undetermined	Previously surveyed by Panamerican.	Undetermined	4.3
	Residence, Greek Revival	13	South Water St	Pike (V)	Wyoming	Eligible		Eligible	4.1
12146.000056		21	Spencer St	Pike (V)	Wyoming	Undetermined		Not NRE	4.3
12146.000057			Spencer St	Pike (V)	Wyoming	Undetermined		Not NRE	4.3
12146.000061	Building	30	Telegraph Rd	Pike (V)	Wyoming	Undetermined		Not NRE	4.3
12146.000062	Residence, Greek Revival	72	Telegraph Rd	Pike (V)	Wyoming	Undetermined		Not NRE	4.3
12146.000069	Residence, Greek Revival	76	West Main St	Pike (V)	Wyoming	Eligible		Eligible	4.1
12146.000074			West Main St	Pike (V)	Wyoming	Undetermined	No location point in CRIS.	Undetermined	4.3
	First Frame School House, ca. 1825/ Rushford School	9024	Lewellen St	Rushford (v), Rushford	Allegany	Undetermined	Previously surveyed by Panamerican	NRE	4.3
00323.000004/0 0323.000103	Museum Greek Revival dwelling, ca. 1850	8972	Main St	Rushford (v), Rushford	Allegany	Eligible		Eligible	4.1
	Dwelling/ Freestall barn (dup of 00323.000065)	9020	Taylor hill road	Rushford	Allegany	Undetermined	Previously surveyed by Panamerican	Not NRE	4.3
00912.000147/0 0912.000064	Residential ca. 1880	11478	NY 98	Freedom	Cattaraugus	Eligible	Also identified as Structures #35 AND 35a in CRIS.	Eligible	4.1
	Stone House (Cattaraugus County Museum)	9824	NY 16	Machias	Cattaraugus	Undetermined	Cattaraugus County Almshouse/ Infirmary 00920.000013 previously determined "not eligible"	Not NRE	4.3
	Morgan Hall(Franklinville Town Hall)		South Park Sq	Franklinville (V)	Cattaraugus	Listed	Park Square HD	Listed (D)	4.1
00948.000004/0 0948.000016	The Blount Library	5	North Main Street	Franklinville (V)	Cattaraugus	Listed	Park Square HD	Listed (D)	4.1
02922.000023/0 2922.000031	Spaulding Farm	13240	Schutt Rd/ NY 39	Sardinia		Eligible		Eligible	4.1
	Naver House (Mauer House), Greek Revival	342	CR 39; S. side, justeast of county line	Arcade	Wyoming	Undetermined	Previously surveyed by Panamerican	NRE (MCD Issues)	4.3
2101.000038	School No. 12 (East Arcade School)	n/a	East Arcade Rd; N.side at Java Lake Rd	Arcade	Wyoming	Undetermined	Previously surveyed by Panamerican	NRE	4.3
12101.000010/1 2101.000027	James House, Greek Revival	7495	NY 98	Arcade	Wyoming	Eligible	No location point in CRIS.	Eligible	4.1
	Eric Lee House, ca. 1870s (Lee-Reinhart House)	7763	County Line Rd	Arcade	Wyoming	Eligible		Eligible	4.1
12101.000020/1 2101.000025	Arcade Center Farm	7298	NY 98	Arcade	Wyoming	Listed	No NRHP form in CRIS.	Listed (I)	4.1
12143.000065/1 2143.000018	Congregational (UCC) Church		Main St	Arcade (V)	Wyoming	Eligible	No location point in CRIS.	Eligible	4.1
	Canadea Dam, 1929	n/a	Canadea Dam Rd	Rushford Lake (h), Canadea	Allegany	n/a	Undetermined. Further investigation & research recommended.		4.2
	Houghton College	1	Willard Ave	Houghton (h),	Allegany	n/a	Undetermined. Further investigation &		4.2
	·			Canadea		L	research recommended.		